



DSWD DROMIC Report #5 on Super Typhoon "Karding"

as of 26 September 2022, 6AM

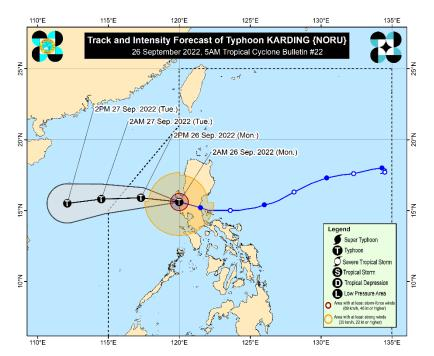
I. Situation Overview

Issued on 26 September 2022 at 5 AM, Typhoon "KARDING" emerges over the coastal waters of Northern Zambales.

Hazards Affecting Land Areas

Heavy Rainfall:

 Until noon today: Heavy to intense with at times torrential rains over Zambales, Bataan, and Tarlac. Moderate to heavy with at times intense rains over the western



portion of Pangasinan, Pampanga, Cavite, and Lubang Islands, Light to moderate with at times heavy rains over Metro Manila, the rest of Pangasinan, La Union, Benguet, Nueva Vizcaya, Nueva Ecija, Bulacan, Rizal, Laguna, and the western portions of Batangas and mainland Occidental Mindoro.

- Under these conditions, scattered to widespread flooding and rain-induced landslides remains likely, especially in areas that are highly or very highly susceptible to these hazard as identified in hazard maps and in localities with significant antecedent rainfall.
- Occasional to monsoon rains are still possible in the next 24 hours over the western sections of Central Luzon, Southern Luzon (including Metro Manila) and Visayas, especially as the rainbands of KARDING moves further away from the landmass. For more information, refer to the 24-Hour Public Weather Forecast issued at 4:00 AM today and the Weather Advisory #3 (Intermediate) issued at 5:00 AM today.

Severe Winds:

- Winds may still reach storm-force in strength within any of the areas where Wind Signal No. 3 is hoisted. Gale-force conditions remain possible within any of the areas where Wind Signal no.2 is hoisted, while strong winds (strong breeze to near gale strength) may still be experienced within any of the areas where Wind Signal No. 1 is currently in effect.
- Rapid de-escalation of wind signals remains likely as KARDING moves further away from the landmass of Luzon.





Coastal Inundation:

• High waves breaking along the coast of Zambales, Bataan, and Pangasinan may cause flooding or inundation in exposed and low-lying coastal communities.

Hazards Affecting Coastal Waters

- Under the influence of KARDING, a Marine Gale Warning remains in effect over the western seaboards of Northern and Central Luzon. For more information, refer to Gale Warning #6 issued at 5:00 AM today.
- The enhanced Southwest Monsoon may also bring moderate to rough seas (1.5 to 3.0 m) over the western seaboards of Southern Luzon, Visayas, and Mindanao. These conditions may be risky for those using small seacrafts. Mariners are advised to take precautionary measures when venturing out to sea and, if possible, avoid navigating in these conditions.

Track and Intensity Outlook

 KARDING is forecast to continue tracking generally westward over the West Philippine Sea towards Vietnam. On the track forecast, it will exit the Philippine Area of Responsibility tonight. It is still forecast to slightly weaken or maintain its strength in the near term as it begins to move away from the landmass of Luzon. A period of re-intensification may occur beginning tonight or tomorrow early morning as the typhoon moves over the West Philippine Sea.

The center of the eye of Typhoon KARDING was estimated based on all available data over the coastal waters of Santa Cruz, Zambales (15.7°N, 119.5°E), moving West Northwestward at 30 km/h with a maximum sustained winds of 140 km/h near the center and gustiness of up to 170 km/h.

Source: DOST-PAGASA Severe Weather Bulletin

II. Status of Affected Areas and Population

A total of 2,408 families or 9,765 persons are affected in 154 barangays in Regions II, III, MIMAROPA, and V see (Table 1).

Table 1. Number of Affected Families / Persons

REGION / PROVINCE / MUNICIPALITY	NUMBER OF AFFECTED			
REGION / PROVINCE / WIGHIGIPALITY	Barangays	Families	Persons	
GRAND TOTAL	154	2,408	9,765	
REGION II	32	233	787	
Isabela	12	85	285	
Dinapigue	2	14	54	
Divilacan	3	44	128	
Palanan	1	9	42	
Ramon	1	8	27	
San Guillermo	5	10	34	
Nueva Vizcaya	15	87	310	
Alfonso Castaneda	1	6	15	
Ambaguio	2	11	42	
Aritao	3	15	64	
Bambang	1	6	17	





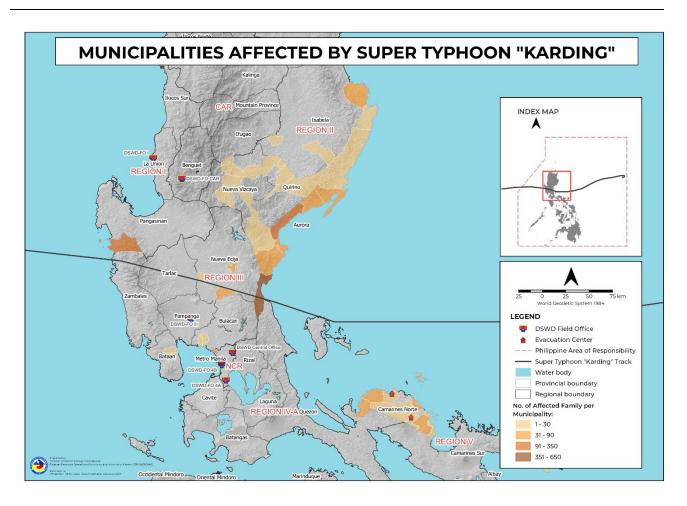
DECION / DROVINCE / MUNICIPALITY	NUM	NUMBER OF AFFECTED			
REGION / PROVINCE / MUNICIPALITY	Barangays	Families	Persons		
Bayombong (capital)	1	3	7		
Dupax del Norte	4	17	50		
Quezon	3	29	115		
Quirino	5	61	192		
Aglipay	1	24	82		
Diffun	1	8	26		
Maddela	2	27	77		
Saguday	1	2	7		
REGION III	76	1,763	7,345		
Aurora	48	1,270	5,417		
Baler (capital)	6	53	221		
Casiguran	8	74	242		
Dilasag	2	12	49		
Dinalungan	3	81	282		
Dingalan	9	619	3,095		
Dipaculao	6	322	1,103		
Maria Aurora	7	29	136		
San Luis	7	80	289		
Bataan	3	40	158		
Abucay	1	25	115		
City of Balanga (capital)	2	15	43		
Bulacan	8	127	531		
City of Malolos (capital)	1	20	60		
Obando (capital)	4	89	406		
Paombong	3	18	65		
Nueva Ecija	7	115	448		
City of Gapan	1	63	268		
Palayan City (capital)	3	36	123		
Zaragoza	3	16	57		
Zambales	10	211	791		
Santa Cruz	10	211	791		
MIMAROPA	7	56	193		
Marinduque	7	56	193		
Gasan	1	3	13		
Santa Cruz	4	8	18		
Torrijos	2	45	162		
REGION V	39	356	1,440		
Camarines Norte	39	336	1,420		
Basud	5	57	205		
	4	57			
Capalonga			239		
Jose Panganiban Labo	4	10	47		
	4	13	50		
Mercedes Sen Lerenza Buiz (Imalda)	1	1	4		
San Lorenzo Ruiz (Imelda)	1	1	3		
San Vicente	2	13	44		
Santa Elena	5	42	199		
Talisay	11	56	296		
Vinzons	2	86	333		
Catanduanes	-	20	20		
Virac (capital)	-	20	20		

Note: The affected persons in Virac, Catanduanes are locally stranded individuals (LSIs) at Virac Port. Ongoing assessment and validation are being conducted.

Source: DSWD FOs







III. Status of Displaced Population

a. Inside Evacuation Center

There are 2,238 families or 9,103 persons currently taking temporary shelter in 194 evacuation centers in Regions II, III, MIMAROPA, and V (see Table 2).

Table 2. Number of Displaced Families / Persons Inside Evacuation Center

•	NUMB	ER OF	NU	MBER OF	DISPLACI	ED
REGION / PROVINCE /	EVACUATION			INSIDE ECs		
MUNICIPALITY	CENTER	S (ECs)	Fam	ilies	Pers	ons
	CUM	NOW	CUM	NOW	CUM	NOW
GRAND TOTAL	194	194	2,242	2,238	9,113	9,103
REGION II	29	29	187	183	644	634
Isabela	12	12	60	56	207	197
Dinapigue	3	3	14	14	54	54
Divilacan	3	3	27	23	77	67
Palanan	1	1	9	9	42	42
San Guillermo	5	5	10	10	34	34
Nueva Vizcaya	12	12	75	75	262	262
Alfonso Castaneda	1	1	6	6	15	15
Aritao	3	3	15	15	64	64
Bambang	1	1	6	6	17	17
Bayombong (capital)	1	1	3	3	7	7
Dupax del Norte	4	4	17	17	50	50
Quezon	2	2	28	28	109	109
Quirino	5	5	52	52	175	175





	NUMB	ER OF	NU	MBER OF	DISPLACE	ED
REGION / PROVINCE /	EVACUATION			INSIDI		
MUNICIPALITY	CENTERS (ECs)		Fami		Pers	ons
	CUM	NOW	CUM	NOW	CUM	NOW
Aglipay	1	1	24	24	82	82
Diffun	1	1	8	8	26	26
Maddela	2	2	19	19	60	60
Saguday	1	1	1	1	7	7
REGION III	108	108	1,667	1,667	6,871	6,871
Aurora	77	77	1,180	1,180	4,965	4,965
Baler (capital)	8	8	49	49	201	201
Casiguran	15	15	74	74	242	242
Dilasag	4	4	12	12	49	49
Dinalungan	3	3	77	77	271	271
Dingalan	14	14	559	559	2,744	2,744
Dipaculao	17	17	306	306	1,043	1,043
Maria Aurora	8	8	29	29	136	136
San Luis	8	8	74	74	279	279
Bataan	3	3	40	40	158	158
Abucay	1	1	25	25	115	115
City of Balanga (capital)	2	2	15	15	43	43
Bulacan	11	11	121	121	509	509
City of Malolos (capital)	1	1	20	20	60	60
Obando	5	5	86	86	396	396
Paombong	5	5	15	15	53	53
Nueva Ecija	7	7	115	115	448	448
City of Gapan	1	1	63	63	268	268
Palayan City (capital)	3	3	36	36	123	123
Zaragoza	3	3	16	16	57	57
Zambales	10	10	211	211	791	791
Santa Cruz	10	10	211	211	791	791
MIMAROPA	17	17	56	56	193	193
Marinduque	17	17	56	56	193	193
Gasan	1	1	3	3	13	13
Santa Cruz	4	4	8	8	18	18
Torrijos	12	12	45	45	162	162
REGION V	40	40	332	332	1,405	1,405
Camarines Norte	40	40	332	332	1,405	1,405
Basud	5	5	55	55	199	199
Capalonga	5	5	57	57	239	239
Jose Panganiban	4	4	10	10	47	47
Labo	4	4	12	12	46	46
Mercedes	1	1	1	1	4	3
San Lorenzo Ruiz (Imelda)	1	1	1	1	3	
San Vicente	2	2	13	13	44	44
Santa Elena	5	5	42	42	199	199
Talisay	12	12	55	55	291	291
Vinzons	1	1	86	86	333	333

Note: Ongoing assessment and validation being conducted.

Source: DSWD FOs

b. Outside Evacuation Center

There are 132 families or 594 persons temporarily staying with their relatives or friends (see Table 3).





Table 3. Number of Displaced Families / Persons Outside Evacuation Center

Table 3. Number of Displaced Families / Feb	NUMBER OF DISPLACED					
DECION / DROVINCE / MUNICIPALITY	OUTSIDE ECs					
REGION / PROVINCE / MUNICIPALITY	Fam	ilies	Persons			
	CUM	NOW	CUM	NOW		
GRAND TOTAL	132	132	594	594		
REGION II	36	36	109	109		
Isabela	25	25	78	78		
Divilacan	17	17	51	51		
Ramon	8	8	27	27		
Nueva Vizcaya	3	3	14	14		
Ambaguio	2	2	8	8		
Quezon	1	1	6	6		
Quirino	8	8	17	17		
Maddela	8	8	17	17		
REGION III	92	92	470	470		
Aurora	86	86	448	448		
Baler (capital)	4	4	20	20		
Dinalungan	4	4	11	11		
Dingalan	60	60	351	351		
Dipaculao	16	16	60	60		
San Luis	2	2	6	6		
Bulacan	6	6	22	22		
Obando	3	3	10	10		
Paombong	3	3	12	12		
REGION V	4	4	15	15		
Camarines Norte	4	4	15	15		
Basud	2	2	6	6		
Labo	1	1	4	4		
Talisay	1	1	5	5		

Note: Ongoing assessment and validation being conducted.

Source: DSWD FOs

c. Total Displaced Population

There are 2,370 families or 9,697 persons displaced in Regions II, III, MIMAROPA, and V (see Table 4).

Table 4. Total Number of Displaced Families / Persons

	TOTAL DISPLACED SERVED					
REGION / PROVINCE / MUNICIPALITY	Fam	ilies	Persons			
REGION / PROVINCE / MONICIPALITI	Total Fa	amilies	Total P	ersons		
	CUM	NOW	CUM	NOW		
GRAND TOTAL	2,374	2,370	9,707	9,697		
REGION II	223	219	753	743		
Isabela	85	81	285	275		
Dinapigue	14	14	54	54		
Divilacan	44	40	128	118		
Palanan	9	9	42	42		
Ramon	8	8	27	27		
San Guillermo	10	10	34	34		
Nueva Vizcaya	78	78	276	276		
Alfonso Castaneda	6	6	15	15		
Ambaguio	2	2	8	8		
Aritao	15	15	64	64		
Bambang	6	6	17	17		
Bayombong (capital)	3	3	7	7		





	TC	TAL DISPLA	CED SERVE	:D		
DECION / DROVINGE / MUNICIPALITY	Fam			Persons		
REGION / PROVINCE / MUNICIPALITY	Total F	amilies	Total P	ersons		
	CUM	NOW	CUM	NOW		
Dupax del Norte	17	17	50	50		
Quezon	29	29	115	115		
Quirino	60	60	192	192		
Aglipay	24	24	82	82		
Diffun	8	8	26	26		
Maddela	27	27	77	77		
Saguday	1	1	7	7		
REGION III	1,759	1,759	7,341	7,341		
Aurora	1,266	1,266	5,413	5,413		
Baler (capital)	53	53	221	221		
Casiguran	74	74	242	242		
Dilasag	12	12	49	49		
Dinalungan	81	81	282	282		
Dingalan	619	619	3,095	3,095		
Dipaculao	322	322	1,103	1,103		
Maria Aurora	29	29	136	136		
San Luis	76	76	285	285		
Bataan	40	40	158	158		
Abucay	25	25	115	115		
City of Balanga (capital)	15	15	43	43		
Bulacan	127	127	531	531		
City of Malolos (capital)	20	20	60	60		
Obando	89	89	406	406		
Paombong	18	18	65	65		
Nueva Ecija	115	115	448	448		
City of Gapan	63	63	268	268		
Palayan City (capital)	36	36	123	123		
Zaragoza	16	16	57	57		
Zambales	211	211	791	791		
Santa Cruz	211	211	791	791		
MIMAROPA	56	56	193	193		
Marinduque	56	56	193	193		
Gasan	3	3	13	13		
Santa Cruz	8	8	18	18		
Torrijos	45	45	162	162		
REGION V	336	336	1,420	1,420		
Camarines Norte	336	336	1,420	1,420		
Basud	57	57	205	205		
Capalonga	57	57	239	239		
Jose Panganiban	10	10	47	47		
Labo	13	13	50	50		
Mercedes	1	1	4	4		
San Lorenzo Ruiz (Imelda)	1	1	3	3		
San Vicente	13	13	44	44		
Santa Elena	42	42	199	199		
Talisay	56	56	296	296		
Vinzons	86	86	333	333		

Note: Ongoing assessment and validation being conducted.

Source: DSWD FOs





IV. Cost of Humanitarian Assistance Provided

A total of \$\mathbb{P}21,401.20\$ worth of assistance was provided to the affected families; of which, \$\mathbb{P}13,601.20\$ from the DSWD and \$\mathbb{P}7,800.00\$ from the Local Government Unit (LGU) (see Table 5).

Table 5. Cost of Assistance Provided to Affected Families / Persons

	COST OF ASSISTANCE					
REGION / PROVINCE / MUNICIPALITY	DSWD	LGU	NGOs	OTHERS	GRAND TOTAL	
GRAND TOTAL	13,601.20	7,800.00	-	-	21,401.20	
REGION III	-	7,800.00	-	-	7,800.00	
Nueva Ecija	-	7,800.00	ı	1	7,800.00	
Zaragoza	-	7,800.00	ı	ı	7,800.00	
REGION V	13,601.20		ı	•	13,601.20	
Camarines Norte	4,300.00	-	ı	1	4,300.00	
Vinzons	4,300.00	1	ı	ı	4,300.00	
Catanduanes	9,301.20	-	-	•	9,301.20	
Virac (capital)	9,301.20	-	-	-	9,301.20	

Source: DSWD FOs

V. Response Actions and Interventions

a. Standby Funds and Prepositioned Relief Stockpile

	_		STOCKPILE		TOTAL		
OFFICE	STANDBY FAMILY FOOD PACKS			OTHER FOOD	STANDBY		
OFFICE	FUNDS	QUANTITY TOTAL COST		QUANTITY TOTAL C		AND NON-FOOD ITEMS (FNIs)	FUNDS & STOCKPILE
TOTAL	186,429,629.22	519,757	312,481,521.44	670,815,223.46	1,169,726,374.12		
DSWD CO	103,014,640.48	-	-	ı	103,014,640.48		
NRLMB NROC	-	60,059	39,543,126.00	134,328,450.70	173,871,576.70		
NRLMB VDRC	-	35,829	23,027,910.00	41,866,641.00	64,894,551.00		
DSWD FO I	5,082,232.51	29,229	18,483,644.80	32,792,901.25	56,358,778.56		
DSWD FO II	5,623,408.00	24,065	12,817,078.00	16,183,811.35	34,624,297.35		
DSWD FO III	5,253,797.79	22,240	11,711,653.47	18,832,269.94	35,797,721.20		
DSWD FO CALABARZON	5,000,000.47	13,840	8,011,252.15	33,654,511.66	46,665,764.28		
DSWD FO MIMAROPA	7,120,619.78	35,404	24,782,800.00	35,438,222.21	67,341,641.99		
DSWD FO V	5,000,000.00	40,229	21,789,868.76	40,933,729.12	67,723,597.88		
DSWD FO NCR	5,000,000.00	3,109	1,941,107.92	9,641,292.66	16,582,400.58		
DSWD FO CAR	5,000,459.84	56,210	37,122,153.31	48,713,896.48	90,836,509.63		
Other FOs	40,334,470.35	199,543.00	113,250,927.03	258,429,497.09	412,014,894.47		

Note: The Inventory Summary is as of 26 September 2022, 12AM.

Source: DRMB and NRLMB

1. Standby Funds

- ₱103.01 million Quick Response Fund (QRF) at the DSWD Central Office
- ₱43.08 million available at DSWD FOs I, II, III, CALABARZON, MIMAROPA, V. NCR, and CAR.
- ₱40.33 million in other DSWD FOs which may support the relief needs of the displaced families due to Super Typhoon Karding through inter-FO augmentation.





2. Prepositioned FFPs and Other Relief Items

- 95,888 FFPs available in Disaster Response Centers; of which, 60,059 FFPs are at the National Resource Operations Center (NROC), Pasay City and 35,829 FFPs are at the Visayas Disaster Resource Center (VDRC), Mandaue City.
- 224,326 FFPs available at DSWD FOs I, II, III, CALABARZON, MIMAROPA, V, NCR, and CAR.
- 199,543 FFPs in other DSWD FOs which may support the relief needs of the displaced families due to Super Typhoon "Karding" through inter-FO
- augmentation.
- ₱670.82 million worth of other FNIs at NROC, VDRC, and DSWD FO warehouses.

b. Food and Non-food Items (FNIs)

DSWD-DRMB

DATE	SITUATIONS / ACTIONS UNDERTAKEN
25 September 2022	 The Disaster Response Management Bureau (DRMB) coordinates with Maynilad for possible augmentation of Bottled Water for the FOs affected by STy Karding. Facilitate the delivery of 500 FFPs to be distributed to the families affected by STY Karding in the Province of Aurora and Polilio Island. Facilitate the delivery of 1,600 FFPs and 1 Generator sets for Dingalan, Aurora.

DSWD FO NCR

DATE	SITUATIONS / ACTIONS UNDERTAKEN
25 September 2022	There are 141 stranded passengers at Manila North Port. The Philippine Ports Authority (PPA) and DSWD FO NCR provided them food.

DSWD FO CAR

DATE	SITUATIONS / ACTIONS UNDERTAKEN
25 September	DSWD FO CAR prepositioned the following relief items to DSWD
2022	Warehouse in Brgy. Camanggan, Laog Clty, Ilocos Norte:
	o 3,000 FFPs, 500 Hygiene Kits, 100 Kitchen Kits, 50 Family Kits
	and 50 Sleeping Kits

DSWD FO MIMAROPA

DATE	SITUATIONS / ACTIONS UNDERTAKEN
25 September	The City Social Welfare and Development Office (CSWDO) of the LGU
	of Calapan City, Oriental Mindoro provided the stranded passengers with malongs, mats, and food.
	 The LGUs of Oriental Mindoro and Odiongan, Romblon provided the stranded passengers with food.

DSWD FO V

DATE	SITUATIONS / ACTIONS UNDERTAKEN
25 September	DSWD FO V ensures availability of FNIs for relief augmentation as
2022	need arises.
	The following relief items are in transit and will be prepositioned in the
	Municipality of Vinzons, Camarines Norte:





DATE	SITUATIONS / ACTIONS UNDERTAKEN
	 200 Family kits, 200 hygiene kits, 200 kitchen kits, 200 sleeping kits, 100 rolls of laminated sacks, 1,000 blankets, and 2,000 malong
	 DSWD FO V delivered 500 FFPs as prepositioned relief goods in Vinzons, Camarines Norte.
	 DSWD FO V provided distilled water to 86 families taking temporary shelter at Vinzons Pilot Elementary School in Vinzons, Camarines Norte.
	 DSWD FO V provided 20 FFPs to the stranded passengers at Virac Port in Catanduanes.

c. Camp Coordination and Camp Management

DSWD FO NCR

DATE		SITUATIONS / ACTIONS UNDERTAKEN							
25 September 2022	2,241 Fam taking temp								
	REGION / PROVINCE /	NUMB EVACUATIO	ER OF N CENTERS	NUMBER OF DISPLACED INSIDE ECs					
	MUNICIPALITY	(EC	Cs)	Fam	ilies	Pers	ons		
		CUM	NOW	CUM	NOW	CUM	NOW		
	NCR	111	111	2,241	2,241	8,759	8,759		
	Metro Manila	111	111	2,241	2,241	8,759	8,759		
	Caloocan City	20	20	39	39	142	142		
	Malabon City	11	11	100	100	388	388		
	Manila City	8	8	411	411	1233	1233		
	Marikina City	5	5	28	28	107	107		
	Muntinlupa City	12	12	881	881	3953	3953		
	Navotas	9	9	270	270	1031	1031		
	Paranaque City	17	17	11	11	39	39		
	Taguig City	7	7	70	70	220	220		
	Quezon City	13	13	252	252	978	978		
	Valenzuela City	9	9	179	179	668	668		
	valenzuela City	9	9	179	179	800	800		

DSWD FO I

DATE	SIT	SITUATIONS / ACTIONS UNDERTAKEN					
25 September 2022	and 24 children conducted pre- High School in • 135 Families o	A total of 22 clients from Area Vocational Rehabilitation Center (AVRC) and 24 children from The Haven Regional Center for Children (THRCC) conducted pre-emptive evacuation and went to Don Federico National High School in Brgy. Bonuan Binloc, Dagupan City, Pangasinan. 135 Families or 449 persons pre-emptively evacuated and are taking temporary shelter in eight (8) ECs in Region I. Details are as follows:					
	REGION / PROVINCE / MUNICIPALITY	REGION / PROVINCE / MUNICIPALITY (ECs) Families Persons					
	CUM NOW CUM NOW CUM REGION 8 8 135 135 449						449
	La Union 1 1 63 63 160						160
	Bangar	1	1	63	63	160	160
	Pangasinan	7	7	72	72	289	289
	Dagupan City	7	7	72	72	289	289
	•						
24 September 2022	 DSWD FO I m provinces. 	nonitored r	no pre-em	ptive eva	acuation	conduct	ed in all





DSWD FO II

DATE	SITUATIONS / ACTIONS UNDERTAKEN						
25 September 2022		• 16 Families or 62 persons pre-emptively evacuated and are taking temporary shelter in three (3) ECs in Region II. Details are as follows:					
		NUMB			NUMBER OF		
	REGION / PROVINCE /	EVACU			INSIDI	E ECs	
	MUNICIPALITY	CENTER	RS (ECs)	Far	nilies	Pers	ons
		CUM	NOW	CUM	NOW	CUM	NOW
	REGION II	3	3	16	16	62	62
	Isabela	3	3	16	16	62	62
	Divilacan	2	2	7	7	20	20
	Palanan	1	1	9	9	42	42
	Four (4) families or 16 persons pre-emptively evacuated and a staying with their relatives or friends in Region II. Details are as follows:						
			N	IUMBER OF	DISPLACED		
	REGION / PROVINCE /	OUTSIDE ECs					
	MUNICIPALITY		Families			Persons	
		CUM	١	NOW	CUM		NOW
	REGION II		4	4		16	16
	Isabela		4	4		16	16
	Divilacan		4	4		16	16

DSWD FO MIMAROPA

DATE	SITUATIONS / ACTIONS UNDERTAKEN						
25 September 2022	guidelines on COV • 56 Families or 193	DSWD FO MIMAROPA ensures adherence to the NDRRMC's guidelines on COVID-19 Preparedness Measures. 56 Families or 193 persons pre-emptively evacuated and are taking temporary shelter in 17 ECs in MIMAROPA. Details are as follows:					
	REGION / PROVINCE /	NUMBE EVACUA	ATION	NUMBER OF DISPLACED INSIDE ECs			
	MUNICIPALITY	CENTERS (ECs)		Families		Persons	
		CUM	NOW	CUM	NOW	CUM	NOW
	MIMAROPA	17	17	56	56	193	193
	Marinduque	17	17	56	56	193	193
	Gasan	1	1	3	3	13	13
	Santa Cruz	4	4	8	8	18	18
	Torrijos	12	12	45	45	162	162
			•				-

d. Other Activities

DSWD-DRMB

DATE	SITUATIONS / ACTIONS UNDERTAKEN
25 September 2022	 The Disaster Response Management Bureau (DRMB) closely coordinates with the concerned Field Offices for significant disaster response updates and augmentation support. All DRMB Quick Response Team (QRT) members and emergency equipment are on standby and ready for deployment. Continuous coordination with the Response Cluster and concerned offices relative to the response actions and interventions on STY Karding. Attended the NDRRMC Virtual Emergency Operations Center (EOC) Coordination with NRLMB and FOI for augmentation support of Generator Sets for DSWD FO III Regional Warehouse.





DSWD-NRLMB

DATE		SITU	JATIONS / AC	TIONS UN	IDERTA	KEN		
25 September	•	DSWD-NRLMB	continuously	repacks	goods	for	possible	relief
2022		augmentation.						

DSWD FO NCR

DATE	SITUATIONS / ACTIONS UNDERTAKEN
25 September 2022	 DSWD FO NCR continuously coordinates with LGUs through their respective Local Social Welfare and Development Offices (LSWDOs) and with Metro Manila Disaster Risk Reduction and Management Council (MMDRRMC) for reports on incidents requiring augmentation support. DSWD FO NCR through DRMD and the Administrative Division ensures the availability and readiness of vehicles and other logistics resources. DSWD FO NCR activated and established its Emergency Operations Center (EOC). DSWD FO NCR activated its Quick Response Team (QRT) and were advised to be on standby for possible augmentation.

DSWD FO CAR

DSWD FO CAR	
DATE	SITUATIONS / ACTIONS UNDERTAKEN
25 September 2022	 DSWD FO CAR activates its Quick Response Team (QRT) to render duty at Regional Operation Center. DSWD FO CAR attended the NDRRMC Virtual EOC Meeting.
23 September 2022	 DSWD FO CAR through the Disaster Response Management Division (DRMD) QRT is on standby at the DRMD Operations Center to monitor the effects of STS Karding. DSWD FO CAR is strategically prepositioning goods to disaster prone areas in the Region. DSWD FO CAR ensures availability of FNIs at the DSWD FO CAR Regional and Satellite warehouses. DSWD FO CAR ensures the availability of transportation and communication services ready for deployment. DSWD FO CAR continuously monitors weather updates and information. The DRMD Disaster Response focal persons in the provinces actively monitor their respective areas of responsibility (AORs) for any untoward incident. DSWD FO CAR continuously coordinates with other National Government Agencies regarding the weather disturbance. The Cordillera Disaster Risk Reduction and Management Council (CRDRRMC) raised the alert level status of the Emergency Operations Center (EOC) to Red alert. DSWD FO CAR conducted internal PDRA meeting on planning for monitoring and response for STS Karding. DSWD FO CAR through the DRMD conducted consultation meeting with the Provincial and Municipal Action Teams (P/MATs) on the management of prepositioned goods in the LGUs. DSWD FO CAR issued advisory regarding STS Karding to QRTs.

DSWD FO I

DATE	SITUATIONS / ACTIONS UNDERTAKEN
25 September	 DSWD FO I continuously monitors the movement of STS Karding
2022	through the DOST-PAGASA) and closely coordinates with the Regional
	Disaster Risk Reduction and Management Council 1 (RDRRMC1).
	 DSWD FO I ensures availability and readiness of resources.





DATE	SITUATIONS / ACTIONS UNDERTAKEN
	 The QRT of Home for Girls conducted a meeting and facility inspection. The QRT of Haven for Women headed by Ms. Hiyasmin Joy N. Rabelas conducted coordination meeting with the staff and briefing with the residents. DSWD FO I, spearheaded by Assistant Regional Director Marlene Febes D. Peralta joined the Coordination Meeting with DSWD Secretary Erwin T. Tulfo and other DSWD FOs to discuss preparatory activities relative to Super Typhoon Karding.
24 September 2022	DSWD FO I spearheaded by the Assistant Regional Director Marlene Febes D. Peralta attended the virtual Weather Updating Session facilitated by the Office of Civil Defense (OCD) in preparation for the possible effects of the STS Karding via Zoom. PAGASA weather updates, landslides and flood susceptibility, and hotdog forecast track were discussed and current situation of the provinces were shared.

DSWD FO II

DATE	SITUATIONS / ACTIONS UNDERTAKEN
25 September 2022	 DSWD FO II, together with other FOs, attended the Emergency Meeting called by DSWD Secretary Erwin T. Tulfo relative to Super Typhoon Karding to discuss situations in each Region. The Disaster Response Monitoring Team (DRMT) of DSWD FO II continuously monitors the possible impacts of STS Karding through close coordination with the Social Welfare and Development Teams (SWADTs) and City/Municipal Action Teams (C/MATs). DSWD FO II continuously monitors and disseminates PAGASA weather bulletins and advisories regarding STS Karding.
24 September 2022	 DSWD FO II ensured availability of (FNIs) at any given time. The Municipal Action Team (MAT) of DSWD FO II together with the Municipal Social Welfare and Development Office (MSWDO) of the LGU of Aparri, Cagayan conducted an inventory of FFPs prepositioned in the municipality. The SWADTs and C/MATs of DSWD FO II in the Provinces of Cagayan, Isabela, Quirino, and Nueva Vizcaya were activated to render 24-hour duty. DSWD FO II activated the DRMD QRT to render 24-hour duty and monitor the possible effects of STS Karding. DSWD FO II facilitated the conduct of Response Cluster Meeting relative to STS Karding.

DSWD FO III

DATE	SITUATIONS / ACTIONS UNDERTAKEN
25 September 2022	 DSWD FO III continuously monitors the prevailing weather system in the Region in coordination with the PAGASA. The Regional and Provincial QRTs are on standby alert and ready for deployment in case of any untoward incidents. DSWD FO III facilitates the emergency procurement of 3,000 bottles of 7-liter purified drinking water which will be distributed to disaster-affected families. DSWD FO III entered into a Memorandum of Agreement (MOA) with Water Districts in Pampanga for the provision of potable water to disaster-affected areas, while MOA signing with the other Water Districts in the six (6) provinces in the Region is on process.
24 September 2022	 DSWD FO III facilitates the ongoing procurement of hygiene kits and materials for the production of FFPs. DSWD FO III requested augmentation of 20,000 FFPs from the NRLMB.





DATE	SITUATIONS / ACTIONS UNDERTAKEN
	DSWD FO III participated in the PDRA conducted by the Regional
	Disaster Risk Reduction and Management Council (RDRRMC).

DSWD FO MIMAROPA

	INOT A
DATE	SITUATIONS / ACTIONS UNDERTAKEN
25 September 2022	 DSWD FO MIMAROPA attended the PDRA at the Regional level. Emergency preparedness and response protocols was raised to CHARLIE. DSWD FO MIMAROPA activated its EOC for monitoring of daily local weather conditions and related eventualities, and ensuring information dissemination to all concerned FO personnel. R/P/C/M QRTs are on an on-call status for possible augmentation and/or deployment. DSWD FO MIMAROPA ensures available of standby logistical equipment and workforce through coordination with SWADT Offices and concerned LGUs for the management of stranded passengers. The Information and Communications Technology Management Section of DSWD FO MIMAROPA is on standby to ensure robust communication system. DSWD FO MIMAROPA closely coordinates with OCD MIMAROPA and RDRRMC MIMAROPA through the latter's virtual EOC to monitor the possible effects of Super Typhoon Karding.

DSWD FO CALABARZON

DATE	SITUATIONS / ACTIONS UNDERTAKEN
DATE 25 September 2022	 The DSWD FO CALABARZON Emergency Operations Center (EOC) including the Quick Response Teams (QRTs) were placed on alert to monitor the possible effects of the weather disturbance in the CALABARZON Region. The DSWD FO CALABARZON attended the Pre-Disaster Risk Assessment (PDRA) that convened on 24 September 2022. The 1,144 members of the Regional and Provincial Quick Response Teams (R PQRTs) trained on Camp Coordination and Camp Management (CCCM), Rapid Damage Assessment and Needs Analysis (RDANA), Incident Command System (ICS), Emergency Operations Center (EOC) Management, Emergency Telecommunications and Psychosocial Processing are placed on standby alert status and were advise for possible deployment and disaster duty. The Local Social Welfare and Development Offices (LSWDOs) in the identified flood, landslide and storm surge-prone areas were advised to undertake pre-emptive evacuation. The members of the Regional Response Cluster were advised to ensure that resources are available should the need arise.
	 The DSWD FO CALABARZON is closely coordinating with RDRRMC IV-A Operations Center, PDRRMCs of Cavite, Laguna, Rizal, and Quezon for any updates regarding the situation.

DSWD FO V

DATE	SITUATIONS / ACTIONS UNDERTAKEN
25 September 2022	 DSWD FO V activates its QRT to render duty at DSWD FO V Response Operations Center. SWADTs in the six (6) provinces in the Region were activated and instructed to coordinate with P/MDRRMOs and C/MSWDOs for updates on affected and displaced population, and other pertinent information.
	inionnation.





DATE	SITUATIONS / ACTIONS UNDERTAKEN
23 September 2022	 DSWD FO V continuously monitors weather updates and other pertinent disaster information. The Resource Operation Section ensures the availability of FFPs and non-food items as need arises.
	 DSWD FO V continuously conducts prepositioning of goods to satellite and/or LGU warehouses.

DSWD FO VI

DATE	SITUATIONS / ACTIONS UNDERTAKEN
24 September	DSWD FO VI continuous to conduct weather monitoring through
2022	DOST-PAGASA social media pages and disseminate the same to
	R/P/C/M QRTs.
	DSWD FO VI facilitated Re-orientation on Disaster Response Photo
	Documentation and DROMIC Reporting to Regional and Provincial
	QRT members of Aklan, Antique, Capiz, Guimaras, and Iloilo.
	DSWD FO VI instructed the QRT to continuously monitor their
	respective AOR and immediately report any disaster-related incidents.
	DSWD FO VI closely coordinates with Provincial Social Welfare and
	Development Office (PSWDO) and other LGUs for significant reports
	on the status of local areas and continuous provision of technical
	·
	assistance on DROMIC Report Writing.
	DSWD FO VI continuously conducts prepositioning and stockpiling of
	FNIs to strategic locations in Western Visayas.
	DSWD FO VI facilitates continuous repacking of FFPs at the Regional
	Warehouse in Oton, Iloilo.
	DSWD FO VI has an ongoing processing of MOA with identified LGUs
	as strategic preposition sites.
	DSWD FO VI submitted a request augmentation of relief supplies from
	NROC/VDRC to be prepositioned in identified preposition sites in
	Western Visayas.
	rvestetti visayas.





VI. Photo Documentation









DSWD Disaster Response Operations Monitoring and Information Center (DROMIC) renders 24/7 duty to monitor Super Typhoon Karding.



25 SEPTEMBER 2022

DSWD Field Office (FO) I prepositions food and non-food items at the DSWD FO I Regional Warehouse in Laoag City, Ilocos Norte in preparation for Super Typhoon Karding.







DSWD Field Office (FO) II prepositions food and non-food items at the DSWD FO II Regional Warehouse in Ugac, Tuguegarao City in preparation for Super Typhoon Karding.



25 SEPTEMBER 2022

DSWD Field Office (FO) III prepositions food and non-food items at the DSWD FO III Regional Warehouse in preparation for Super Typhoon Karding.















DSWD Field Office II renders 24/7 duty to monitor Super Typhoon Karding.



25 SEPTEMBER 2022

DSWD Field Office III headed by Regional Director Jonathan V. Dirain renders 24/7 duty to continuously monitor the movement of Super Typhoon Karding.







DSWD Field Office III through the Provincial Extension Office - Aurora, closely coordinates with the Local Government Units of Aurora relative to Super Typhoon Karding.



25 SEPTEMBER 2022

DSWD Field Office CALABARZON headed by Regional Director Barry R. Chua, renders 24/7 duty at the Regional Operations Center to monitor Super Typhoon Karding.







DSWD Field Office CALABARZON together with the Local Disaster Risk Reduction Management Council (LDRRMC) of Patnanungan and Burdeos, Quezon, monitors the situation of the Local Government Units (LGUs) of Quezon relative to Super Typhoon Karding.



25 SEPTEMBER 2022

DSWD Field Office I Quick Response Team (QRT) of Haven for Women, headed by Ms. Hiyasmin Joy N. Rabelas, facilitates the facility inspection and conducts coordination meeting with staff and briefing with residents.







DSWD Field Office II and the Social Welfare and Development Teams (SWADTs) in Cagayan, Isabela, Quirino and Nueva Vizcaya are in close coordination with the Municipal Action Teams for possible impact/s of STY KARDING in their respective areas of assignment (AOR).



25 SEPTEMBER 2022


DSWD Filed Office II, through the Municipal Social Welfare and Development Office (MSWDO) and Municipal Action Team (MAT) of Bambang, Nueva Vizcaya, facilitates the repacking of family food packs.







DSWD Field Office III enters into Memorandum of Agreement with Water Districts in Pampanga for the provision of potable waters to the disaster affected areas.



25 SEPTEMBER 2022

DSWD Field Office III facilitates the unloading of food and non-food items in the Regional Satellite Warehouse as augmentation support to families affected by STY Karding.















DSWD Field Office V facilitates the distribution of family food packs to families in Vinzons, Camarines Norte who have forced evacuated due to STY Karding.









DSWD Field Office CAR Quick Response Team (QRT), together with the QRTs of the different SWAD Offices in the Region, continuously monitors areas of responsibility and manage disaster response operations for affected families of STY Karding.



24 SEPTEMBER 2022

DSWD Field Office II through the Municipal Action Team (MAT) and Municipal Social Welfare and Development Office (MSWDO) personnel of Aparri, Cagayan, conducts inventory of the family food packs prepositioned at the municipality in preparation for Super Typhoon Karding.









The Disaster Response Operations Monitoring and Information Center (DROMIC) of DSWD-DRMB is closely coordinating with the concerned DSWD FOs for significant disaster response updates and assistance provided.

Prepared by:

MARIE JOYCE G. RAFANAN JAN ERWIN ANDREW I. ONTANILLAS PHIL JOBERT A. ZALDIVAR AARON JOHN B. PASCUA Released by:

MARC LEO L. BUTAC