



DSWD DROMIC Report #7 on Severe Tropical Storm "Paeng"

as of 29 October 2022, 6AM

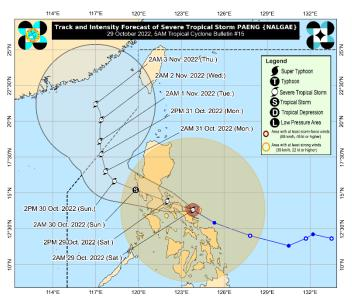
I. Situation Overview

Issued on 29 October 2022 at 5 AM, SEVERE TROPICAL STORM "PAENG" CROSSES THE SOUTHERN TIP OF CATANDUANES AND MAKES LANDFALL IN CAMARINES SUR

Hazards affecting Land Areas

Heavy Rainfall:

 Through this morning: Heavy to intense with at times torrential rains over Bicol Region, Aklan, Antique, Capiz, Iloilo, Guimaras, Quezon including Pollilo Islands, Marinduque, Romblon, Mindoro Provinces, and the northern portion of Palawan including



Calamian and Cuyo Islands. Moderate to heavy with at times intense rains likely over Metro Manila, Aurora, Bulacan, Negros Occidental, Northern Samar, the eastern portion of mainland Cagayan Valley, and the rest of CALABARZON and Palawan. Light to moderate with at times heavy rains possible over Cordillera Administrative Region, Zamboanga Peninsula, and the rest of Cagayan Valley, Central Luzon, and Visayas.

- This morning through evening: Heavy to intense with at times torrential rains likely over Metro Manila, CALABARZON, Marinduque, Romblon, Mindoro Provinces, and the northern portion of Palawan including Calamian and Cuyo Islands. Moderate to heavy with at times intense rains likely over mainland Cagayan Valley, Cordillera Administrative Region, Western Visayas, Aurora, Nueva Ecija, Pampanga, Bulacan, Bataan, and Camarines Provinces. Light to moderate with at times heavy rains possible over Ilocos Region and the rest of Visayas, Central Luzon, and Bicol Region.
- Tonight through tomorrow morning: Metro Manila, Zambales, Bataan, Tarlac, Pampanga, Bulacan, Rizal, Laguna, Cavite, and Batangas. Moderate to heavy with at times intense rains likely over mainland Cagayan Valley, Cordillera Administrative Region, Western Visayas, Quezon including Pollilo Islands, Marinduque, Mindoro Provinces, and the rest of Central Luzon. Light to moderate with at times heavy rains possible over Ilocos Region, Camarines Provinces, Romblon, and the northern portion of Palawan including Calamian and Cuyo Islands.
- Under these conditions, widespread flooding and rain-induced landslides are expected, especially in areas that are highly or very highly susceptible to these hazard as identified in hazard maps and in localities with significant antecedent rainfall.

Severe Winds:

 Winds of at most storm-force strength may occur within any of the areas where Wind Signal No. 3 is hoisted, while winds reaching reach gale-force strength are possible within any of the areas where Wind Signal No. 2 is in effect. Areas under Wind Signal No.1 may experience strong winds (strong breeze to near gale strength) throughout the passage of the tropical cyclone.





• The surge of the Northeast Monsoon enhanced by PAENG will also bring strong winds with gusts reaching gale-force strength over Batanes, Babuyan Islands, Ilocos Norte, the northern and eastern portions of mainland Cagayan, and the northern portion of Apayao.

Coastal Inundation:

 There is minimal to moderate risk of storm surge of up to 2.0 m in height which may cause inundation or flooding in the low-lying and exposed coastal areas of mainland Bicol Region, Catanduanes, Aurora, Quezon including Polillo Islands, Marinduque, the northern portion of Masbate including Ticao and Burias Islands, and the eastern portion of Batangas. For more information refer to Storm Surge Warning #4 issued at 2:00 AM today.

Hazards affecting Coastal Waters

• Under the influence of the surge of the Northeast Monsoon and Severe Tropical Storm PAENG, a marine gale warning remains in effect over the seaboards of Luzon and Visayas and the western seaboard of Mindanao. For more information, refer to Gale Warning #12 issued at 5:00 AM today.

Track and Intensity Outlook

- Severe Tropical Storm PAENG is forecast to continue moving west northwestward through Sunday across Luzon. On the forecast track, the center of PAENG will traverse the Bicol Peninsula until this noon before crossing the CALABARZON-Metro Manila-southern Central Luzon area this early afternoon through tomorrow early morning.
- Frictional effects associated with interaction with the Luzon landmass may result in weakening into a tropical storm within 24 hours, possibly earlier. However, PAENG may re-intensify into a severe tropical storm once it reaches the West Philippine Sea.
- Recent landfalls: Virac, Catanduanes (1:10 AM); Caramoan, Camarines Sur (1:40AM)

The center of Severe Tropical Storm "PAENG" was estimated based on all available data including those from Daet and Baler Doppler Weather Radars in the vicinity of Siruma, Camarines Sur (14.0 °N, 123.3 °E) moving West Northwestward at 30 km/h with a maximum sustained winds of 95 km/h near the center and gustiness of up to 160 km/h.

Source: DOST-PAGASA Severe Weather Bulletin

II. Status of Affected Areas and Population

A total of **97,206 families** or **409,455 persons** are affected in **733 barangays** in **Regions CALABARZON**, V, VI, VII, VIII, IX, XII, Caraga, and BARMM (see Table 1).

REGION / PROVINCE / MUNICIPALITY	NUMBER OF AFFECTED				
REGION / PROVINCE / MONICIPALITY	Barangays	Families	Persons		
GRAND TOTAL	733	97,206	409,455		
CALABARZON	29	309	983		
Laguna	6	83	196		
Bay	2	7	29		
Kalayaan	1	6	20		
Liliw	3	70	147		
Quezon	23	226	787		
Agdangan	2	4	13		
Atimonan	2	15	52		
Burdeos	1	33	142		

Table 1. Number of Affected Families / Persons





	NUMBER OF AFFECTED						
REGION / PROVINCE / MUNICIPALITY	Barangays	Families	Persons				
Gumaca	12	139	474				
Pagbilao	1	24	64				
Pitogo	2	4	11				
Real	3	7	31				
REGION V	345	15,728	64,659				
Albay	104	5,246	21,571				
Camalig	6	414	1,487				
Daraga (Locsin)	18	630	2,589				
Guinobatan	5	585	1,916				
Legazpi City (capital)	6	1,047	4,983				
Libon	12	162	4,983				
City of Ligao	17	280	1,041				
Malilipot	13	1,119	5,083				
Manito	4	125	307				
Oas	10	98	307				
	5		2,123				
Rapu-Rapu		479	,				
Santo Domingo (Libog)	2	62	210				
Tiwi	6	245	875				
Camarines Norte	51	936	3,456				
Basud	7	198	758				
Capalonga	2	34	118				
Daet (capital)	6	71	248				
Jose Panganiban	3	27	100				
Labo	4	11	48				
Mercedes	9	192	685				
San Lorenzo Ruiz (Imelda)	5	46	169				
San Vicente	3	34	122				
Santa Elena	3	29	107				
Talisay	5	27	114				
Vinzons	4	267	987				
Camarines Sur	130	8,082	33,937				
Baao	1	1	7				
Bombon	2	47	200				
Buhi	4	148	559				
Bula	1	37	152				
Cabusao	5	478	1,959				
Calabanga	4	331	1,317				
Camaligan	10	1,177	4,818				
Canaman	7	152	633				
Caramoan	1	21	85				
Del Gallego	2	87	388				
Gainza	7	349	1,435				
Garchitorena	3	109	443				
Goa	3	42	151				
Lagonoy	3	133	538				
Libmanan	21	2,133	9,112				
Lupi	2	189	796				
Magarao	5	19	91				
Milaor	2	91	383				
	-	522	2,133				
Minalabac	5						
	2	143	586				
Minalabac Nabua Naga City	23	143 51	586 227				
Minalabac Nabua	2	143					
Minalabac Nabua Naga City	2 3 3 3	143 51	227				
Minalabac Nabua Naga City Ocampo	2 3 3 3 3 3 3	143 51 34	227 145				
Minalabac Nabua Naga City Ocampo Pamplona	2 3 3 3	143 51 34 26	227 145 102				





	NUMBER OF AFFECTED					
REGION / PROVINCE / MUNICIPALITY	Barangays	Families	Persons			
Sagñay	1	8	21			
San fernando	4	273	1,172			
San Jose	1	71	292			
Sipocot	2	253	1,065			
Siruma	7	217	886			
Tinambac	4	161	687			
Catanduanes	29	604	2,406			
Baras	9	109	385			
Bato	5	237	900			
Caramoran	2	44	194			
Gigmoto	4	148	692			
Pandan	3	13	29			
San Miguel	3	10	48			
Viga	3	42	158			
Masbate	9	155	666			
Balud	5	45	161			
City of Masbate (capital)	3	104	475			
Monreal	1	6	30			
Sorsogon	22	705	2,623			
Irosin	3	25	104			
Magallanes	1	20	6			
Prieto Diaz	7	477	1,794			
City of Sorsogon (capital)	11	202	719			
REGION VI	259	39,217	135,025			
Aklan	48	8,195	26,194			
Banga	2	12	45			
Kalibo (capital)	7	730	2,789			
Libacao	1	135	2,789			
Madalag	7	193	715			
New Washington	16	4,931	14,901			
Malinao	3	4,931	85			
Numancia	12	2,170	7,109			
Antique	41	2,170	12,772			
San Jose (capital)	16	2,005	9,763			
Tobias Fornier (Dao)	8	2,090	<u>9,703</u> 267			
Valderrama	2	42	158			
Culasi	15	678	2,584			
Capiz	112	21,703	<u>68,440</u>			
Cuartero	7	1,277	5,362			
Dao	6	228	777			
Dumalag	6	275	899			
Ivisan	2	36	135			
Jamindan	4	92	320			
Ma-ayon	4	6	21			
Marayon Mambusao	26	15,101	43,437			
Panay	4	27	81			
Pilar	4	5	16			
Pontevedra	10	381	1,290			
President Roxas	2	21	79			
Sapi-an	8	718	2,880			
Sigma	16	2,847	10,575			
			2,568			
Tapaz Iloilo	16 24	689				
		1,866	6,890			
Dingle City of Poppi	1	3	2 096			
City of Passi	6	869	2,986			
Pototan Son Dionisio	1	12	40			
San Dionisio	6	787	3,157			





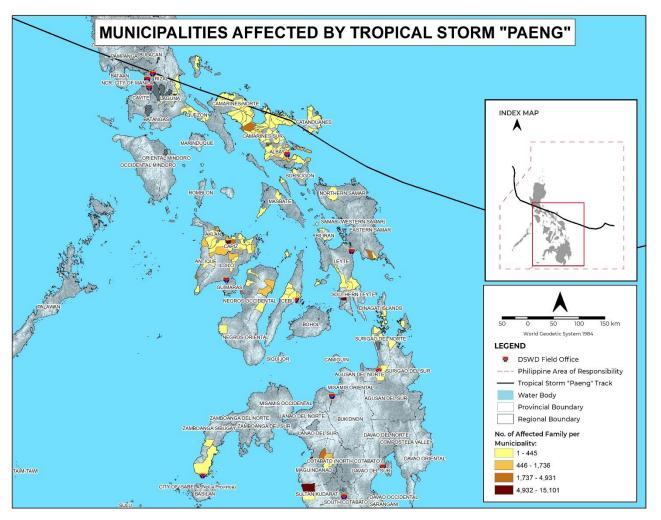
	NUMBER	OF AFFECTE	D
REGION / PROVINCE / MUNICIPALITY	Barangays	Families	Persons
San Enrique	2	29	117
Sara	8	166	579
Negros Occidental	34	4,570	20,729
Bacolod City (capital)	7	308	1,400
Calatrava	10	974	4,870
Enrique B. Magalona (Saravia)	1	90	242
San Carlos City	6	589	2,468
City of Sipalay	1	20	98
Valladolid	9	2,589	11,651
REGION VII	17	406	1,699
Cebu	15	149	680
Asturias	1	1	7
Balamban	1	10	81
Bantayan	1	1	4
Cebu City (capital)	1	5	16
Compostela	2	14	62
Consolacion	1	3	9
Liloan	2	18	95
Mandaue City	2	64	281
Minglanilla	1	8	46
San Francisco	1	13	35
Toledo City	2	12	44
Negros Oriental	2	257	1,019
City of Guihulngan	2	257	1,019
REGION VIII	23	14,281	71,474
Biliran	4	25	103
Almeria	1	15	58
Biliran	1	2	10
Maripipi	2	8	35
Eastern Samar	2	4,338	21,687
Balangiga	1	4,336	21,680
Giporlos	1	2	7
Leyte	13	9,834	49,291
Albuera	1	100	500
Abuyog	2	48	152
Bato	5	9,434	47,154
City of Baybay	2	165	1,050
Hindang	1	15	75
Mahaplag	2	72	360
Northern Samar	4	84	393
Catarman (capital)	2	34	149
Lope de Vega	2	50	244
REGION IX	4	453	2,265
Zamboanga del Norte	1	8	40
Sirawai	1	8	40
Zamboanga del Sur	3	445	2,225
Zamboanga City	3	445	2,225
REGION XII	32	12,912	64,209
North Cotabato	20	4,935	24,675
Aleosan	20	4,333 97	485
Libungan	6	1,736	8,680
Midsayap	2	8	40
Pigkawayan	10	3,094	15,470
Sultan Kudarat	10	7,977	39,534
	3	233	<u> </u>
Kalamansig	9		
		7,744	38,720
CARAGA	17	381	1,545





	NUMBER	NUMBER OF AFFECTED					
REGION / PROVINCE / MUNICIPALITY	Barangays	Families	Persons				
Agusan del Norte	3	110	466				
Butuan City (capital)	3	110	466				
Dinagat Island	4	11	31				
Cagdianao	1	2	8				
San Jose (capital)	3	9	23				
Surigao del Norte	10	260	1,048				
Bacuag	1	3	8				
Claver	1	17	52				
Del Carmen	1	20	81				
Mainit	3	7	24				
Malimono	1	15	59				
Placer	1	61	141				
Surigao City (capital)	2	137	683				
BARMM	7	13,519	67,596				
Cotabato City	7	13,519	67,596				

Source: DSWD FOs







III. Status of Displaced Population

a. Inside Evacuation Center

There are **12,304 families** or **48,808 persons** currently taking temporary shelter in **506 evacuation centers** in **Regions CALABARZON**, V, VI, VII, VIII, IX, XII, and **Caraga** (see Table 2).

Table 2. Number of Displaced F	NUMBE					חי	
REGION / PROVINCE /	EVACU		NUMBER OF DISPLACED INSIDE ECs				
MUNICIPALITY					Pers	ons	
	CUM	NOW	Fami CUM	NOW	CUM	NOW	
GRAND TOTAL	527	506	13,184	12,304	51,818	48,808	
CALABARZON	28	28	274	274	852	852	
Laguna	6	6	83	83	196	196	
Bay	2	2	7	7	29	29	
Kalayaan	1	1	6	6	20	20	
Liliw	3	3	70	70	147	147	
Quezon	22	22	191	191	656	656	
Agdangan	2	2	4	4	13	13	
Atimonan	1	1	8	8	15	15	
Burdeos	1	1	33	33	142	142	
Gumaca	14	14	115	115	391	391	
Pagbilao	1	1	24	24	64	64	
Real	3	3	7	7	31	31	
REGION V	284	284	6,372	6,372	25,521	25,521	
Albay	119	119	3,916	3,916	16,154	16,154	
Camalig	2	2	, 118	, 118	401	401	
Daraga (Locsin)	19	19	630	630	2,589	2,589	
Guinobatan	4	4	581	581	1,903	1,903	
Legazpi City (capital)	11	11	398	398	2,252	2,252	
Libon	16	16	162	162	651	651	
City of Ligao	24	24	280	280	1,041	1,041	
Malilipot	12	12	1,119	1,119	5,083	5,083	
Manito	3	3	125	125	307	307	
Oas	8	8	36	36	123	123	
Rapu-Rapu	8	8	160	160	719	719	
Santo Domingo (Libog)	2	2	62	62	210	210	
Tiwi	10	10	245	245	875	875	
Camarines Norte	64	64	799	799	2,898	2,898	
Basud	9	9	170	170	641	641	
Capalonga	3	3	32	32	107	107	
Daet (capital)	8	8	69	69	239	239	
Jose Panganiban	2	2	17	17	66	66	
Labo	6	6	11	11	48	48	
Mercedes	15	15	141	141	467	467	
San Lorenzo Ruiz (Imelda)	5	5	46	46	169	169	
San Vicente	6	6	27	27	95	95	
Talisay	7	7	26	26	105	105	
Vinzons	3	3	260	260	961	961	
Camarines Sur	59	59	888	888	3,598	3,598	
Ваао	1	1	1	1	7	7	
Buhi	4	4	148	148	559	559	
Bula	1	1	2	2	5	5	
Cabusao	3	3	124	124	483	483	
Calabanga	2	2	39	39	134	134	
Canaman	5	5	38	38	168	168	
Del Gallego	2	2	87	87	388	388	

Table 2. Number of Displaced Families / Persons Inside Evacuation Center





REGION / PROVINCE / MUNICIPALITY					NUMBER OF DISPLACED INSIDE ECs			
		EVACUATION CENTERS (ECs)		Families		Persons		
	CUM	NOW	CUM	NOW	CUM	NOW		
Gainza	4	4	24	24	75	75		
Lagonoy	2	2	32	32	124	124		
Libmanan	1	1	4	4	14	14		
Magarao	4	4	19	19	91	91		
Milaor	2	2	3	3	14	14		
Naga City	7	7	51	51	227	227		
Ocampo	5	5	34	34	145	145		
Pamplona	3	3	26	26	102	102		
Presentacion (Parubcan)	3	3	23	23	95	95		
Sagñay	1	1	8	8	21	21		
Siruma	5	5	64	64	259	259		
Tinambac	4	4	161	161	687	687		
Catanduanes	12	12	136	136	518	518		
Baras	5	5	55	55	199	199		
Caramoran	1	1	16	16	87	87		
Pandan	2	2	13	13	29	29		
San Miguel	3	3	13	13	<u> </u>	45		
Viga	1	1	42	42	158	158		
Masbate	9	9	155	155	666	666		
Balud	5	5	45	45	161	161		
City of Masbate (capital)	3	3	104	104	475	475		
Monreal	1	1	6	6	30	30		
Sorsogon	21	21	478	478	1,687	1,687		
Irosin	3	3	25	25	104	104		
Magallanes	1	1	25	25	6	6		
Prieto Diaz	5	5	262	262	904	904		
City of Sorsogon (capital)	12	12	190	190	<u> </u>	673		
REGION VI	166	155	5,120	4,443	19,367	17,167		
Aklan	48	40	1,414	1,143	5,060	4,307		
Banga	1	1	2	2	10	10		
Kalibo (capital)	9	9	598	695	2,262	2,648		
Libacao	4	4	135	135	550	550		
Madalag	13	13	187	187	697	697		
New Washington	4	4	123	39	445	189		
Malinao	3	3	24	24	85	85		
Numancia	14	6	345	61	1,011	128		
Antique	22	22	232	232	764	764		
San Jose (capital)	10	10	99	99	384	384		
Tobias Fornier (Dao)	1	1	4	4	18	18		
Valderrama	2	2	42	42	158	158		
Culasi	9	9	87	87	204	204		
Capiz	50	50	1,211	805	4,281	2,834		
Cuartero	5	5	52	52	258	258		
Dao	7	7	95	95	304	304		
Ivisan	2	2	36	36	135	135		
Jamindan	1	1	21	21	65	65		
Ma-ayon	4	4	6	6	21	21		
Panay	4	4	27	27	81	81		
Pilar	1	1	5	5	16	16		
Pontevedra	8	8	304	304	915	915		
President Roxas	1	1	21	21	80	80		
Sapi-an	1	1	10	10	32	32		
		,	10		-			
		1	33	33	114	114		
Sapi-an Sigma Tapaz	1 15	1 15	<u>33</u> 601	33 195	114 2,260	114 813		





	NUMBI	FR OF	NU	MBER OF	DISPLACE	ED	
REGION / PROVINCE /	EVACUATION		INSIDE ECs				
MUNICIPALITY	CENTER		Fami		Persons		
	CUM	NOW	CUM	NOW	CUM	NOW	
Dingle	1	1	3	3	11	11	
City of Passi	10	10	869	869	2,986	2,986	
Pototan	1	1	12	12	40	40	
San Dionisio	1	1	30	30	110	110	
San Enrique	1	1	24	24	102	102	
Sara	9	9	164	164	567	567	
Negros Occidental	23	20	1,161	1,161	5,446	5,446	
Bacolod City (capital)	6	3	73	73	305	305	
Calatrava	8	8	755	755	3,775	3,775	
San Carlos City	8	8	331	331	1,350	1,350	
City of Sipalay	1	1	2	2	16	16	
REGION VII	18	8	402	199	1,684	874	
Cebu	16	7	145	39	665	158	
Asturias	1	1	1	1	7	1	
Balamban	1	-	10	-	81	-	
Bantayan	1	1	1	1	4	4	
Cebu City (capital)	1	1	5	5	16	16	
Compostela	2	2	14	14	62	62	
Liloan	4	-	18	-	95		
Mandaue City	3	-	64	_	281	_	
Minglanilla	1	1	8	8	46	46	
San Francisco	1	-	13	-	35		
Toledo City	1	1	13	10	38	29	
Negros Oriental	2	1	257	160	1,019	716	
City of Guihulngan	2	1	257	160	1,019	716	
REGION VIII	9	9	162	162	658	658	
Biliran	3	3	24	24	98	98	
Almeria	1	1	15	15	58	58	
Biliran	1	1	2	2	10	10	
Maripipi	1	1	7	7	30	30	
Leyte	3	3	57	57	181	181	
Abuyog	2	2	48	48	152	152	
Bato	1	1	9	9	29	29	
Northern Samar	3	3	81	81	379	379	
Catarman (capital)	2	2	34	34	149	149	
Lope de Vega	1	1	47	47	230	230	
REGION IX	3	3	445	445	2,225	2,225	
Zamboanga del Sur	3	3	445	445	2,225	2,225	
Zamboanga City	3	3	445	445	2,225	2,225	
REGION XII	1	1	58	58	114	114	
North Cotabato	1	1	58	58	114	114	
Midsayap	1	1	58	58	114	114	
CARAGA	18	18	351	351	1,397	1,397	
Agusan del Norte	4	4	80	80	318	318	
Butuan City (capital)	4	4	80	80	318	318	
Dinagat Island	4	4	11	11	310 31	31	
		-	2	2	8	8	
Candianao	1		~		-		
Cagdianao San Jose (capital)	1	-	9	9	23	2.5	
San Jose (capital)	3	3	9 260	9 260	23 1.048	23 1.048	
San Jose (capital) Surigao del Norte	3 10	3 10	260	260	1,048	1,048	
San Jose (capital) Surigao del Norte Bacuag	3 10 1	3 10 1	260 3	260 3	1,048 <i>8</i>	1,048 8	
San Jose (capital) Surigao del Norte Bacuag Claver	3 10 1 1	3 10 1 1	260 3 17	260 3 17	1,048 8 52	1,048 8 52	
San Jose (capital) Surigao del Norte Bacuag Claver Del Carmen	3 10 1 1 1 1	3 10 1 1 1	260 3 17 20	260 3 17 20	1,048 8 52 81	1,048 8 52 81	
San Jose (capital) Surigao del Norte Bacuag Claver	3 10 1 1	3 10 1 1	260 3 17	260 3 17	1,048 8 52	1,048 8 52	





	NUMBER OF		UMBER OF NUMBER OF DISPLACED					
REGION / PROVINCE /	EVACUATION		EVACUATION			INSIDE	ECs	
MUNICIPALITY	CENTERS (ECs)		Families		Persons			
	CUM	NOW	CUM	NOW	CUM	NOW		
Surigao City (capital)	2	2	137	137	683	683		

Source: DSWD FOs

b. Outside Evacuation Center

There are **2,589 families** or **12,214 persons** temporarily staying with their relatives or friends (see Table 3).

Table 3. Number of Displaced Families / Persons Outside Evacuation Center

Table 5. Number of Displaced Families / Fe	NUMBER OF DISPLACED						
	OUTSIDE ECs						
REGION / PROVINCE / MUNICIPALITY	Fami		Persons				
	CUM	NOW	CUM	NOW			
GRAND TOTAL	2,595	2,589	12,242	12,214			
CALABARZON	35	35	131	131			
Quezon	35	35	131	131			
Atimonan	7	7	37	37			
Gumaca	24	24	83	83			
Pitogo	4	4	11	11			
REGION V	1,592	1,592	6,494	6,494			
Albay	1,330	1,330	5,417	5,417			
Camalig	296	296	1,086	1,086			
Guinobatan	4	4	13	13			
Legazpi City (capital)	649	649	2,731	2,731			
Oas	62	62	183	183			
Rapu-Rapu	319	319	1,404	1,404			
Camarines Norte	137	137	536	536			
Basud	28	28	116	116			
Capalonga	2	2	11	11			
Daet (capital)	2	2	9	9			
Jose Panganiban	10	10	34	34			
Mercedes	51	51	218	218			
San Vicente	7	7	11	11			
Santa Elena	29	29	107	107			
Talisay	1	1	4	4			
Vinzons	7	7	26	26			
Camarines Sur	71	71	326	326			
Bula	1	1	5	5			
Siruma	70	70	321	321			
Catanduanes	42	42	169	169			
Baras	13	13	59	59			
Caramoran	28	28	107	107			
San Miguel	1	1	3	3			
Sorsogon	12	12	46	46			
City of Sorsogon (capital)	12	12	46	46			
REGION VI	930	924	5,435	5,407			
Aklan	76	76	2,072	2,072			
Banga	10	10	35	35			
Madalag	6	6	18	18			
New Washington	50	50	194	194			
Numancia	10	10	1,825	1,825			
Antique	79	79	307	307			
San Jose (capital)	15	15	48	48			
Tobias Fornier (Dao)	63	63	249	249			
Culasi	1	1	10	10			





	NUMBER OF DISPLACED						
REGION / PROVINCE / MUNICIPALITY	OUTSIDE ECs						
	Fami	lies	Pers	ons			
	CUM	NOW	CUM	NOW			
Capiz	767	761	3,030	3,002			
Cuartero	314	314	1,299	1,299			
Dao	133	133	473	473			
Jamindan	53	53	165	165			
Panay	8	8	33	33			
Pontevedra	77	77	375	375			
Sigma	97	97	386	386			
Tapaz	85	79	299	271			
lloilo	5	5	15	15			
San Enrique	5	5	15	15			
Negros Occidental	3	3	11	11			
San Carlos City	3	3	11	11			
REGION VII	4	4	15	15			
Cebu	4	4	15	15			
Consolacion	3	3	9	9			
Toledo City	1	1	6	6			
REGION VIII	4	4	19	19			
Biliran	1	1	5	5			
Maripipi	1	1	5	5			
Northern Samar	3	3	14	14			
Lope de Vega	3	3	14	14			
CARAGA	30	30	148	148			
Agusan del Norte	30	30	148	148			
Butuan City (capital)	30	30	148	148			

Source: DSWD FOs

c. Total Displaced Population

There are 14,893 families or 61,022 persons displaced in Regions CALABARZON, V, VI, VII, VIII, IX, XII and Caraga (see Table 4).

Table 4. Total Number of Displaced Families / Persons

·	TOTAL DISPLACED SERVED						
REGION / PROVINCE / MUNICIPALITY	Fami	lies	Persons				
REGION / PROVINCE / MONICIPALITY	Total Fa	amilies	Total Pe	ersons			
	CUM	NOW	CUM	NOW			
GRAND TOTAL	15,779	14,893	64,060	61,022			
CALABARZON	309	309	983	983			
Laguna	83	83	196	196			
Bay	7	7	29	29			
Kalayaan	6	6	20	20			
Liliw	70	70	147	147			
Quezon	226	226	787	787			
Agdangan	4	4	13	13			
Atimonan	15	15	52	52			
Burdeos	33	33	142	142			
Gumaca	139	139	474	474			
Pagbilao	24	24	64	64			
Pitogo	4	4	11	11			
Real	7	7	31	31			
REGION V	7,964	7,964	32,015	32,015			
Albay	5,246	5,246	21,571	21,571			
Camalig	414	414	1,487	1,487			
Daraga (Locsin)	630	630	2,589	2,589			
Guinobatan	585	585	1,916	1,916			





	TOTAL DISPLACED SERVED				
REGION / PROVINCE / MUNICIPALITY	Families		Perso		
	Total Fa		Total Pe		
	CUM	NOW	CUM	NOW	
Legazpi City (capital)	1,047	1,047	4,983	4,983	
Libon	162	162	651	651	
City of Ligao	280	280	1,041	1,041	
Malilipot	1,119	1,119	5,083	5,083	
Manito	125	125	307	307	
Oas Dawn Dawn	98	98	306	306	
Rapu-Rapu	479	479	2,123	2,123	
Santo Domingo (Libog) Tiwi	62	62	210	210	
	245	245	875	875	
Camarines Norte	936	936	3,434	3,434	
Basud	198	198	757	757	
Capalonga	34	34	118	118	
Daet (capital)	71	71	248	248	
Jose Panganiban	27	27	100	100	
Labo	11	11	48	48	
Mercedes San Lorenzo Ruiz (Imelda)	192 46	192 46	685 169	<u> </u>	
San Vicente					
San vicente Santa Elena	<u>34</u> 29	34 29	106 107	<u> </u>	
Talisay	29	29 27	107		
Vinzons			987	<u>109</u> 987	
Camarines Sur	267 959	267 959	3,924	3,924	
Baao	959	959	3,924 7	<u> </u>	
Baao Buhi	148	148	559	559	
Bula	3	3	10	<u></u>	
Cabusao	124	124	483	483	
Calabanga	39	39	134	134	
Canaman	39	39	168	168	
Del Gallego	87	87	388	388	
Gainza	24	24	75	75	
Lagonoy	32	32	124	124	
Libmanan	4	4	14	14	
Magarao	19	19	91	91	
Milaor	3	3	14	14	
Naga City	51	51	227	227	
Ocampo	34	34	145	145	
Pamplona	26	26	140	140	
Presentacion (Parubcan)	23	23	95	95	
Sagñay	8	8	21	21	
Siruma	134	134	580	580	
Tinambac	161	161	687	687	
Catanduanes	178	178	687	687	
Baras	68	68	258	258	
Caramoran	44	44	194	194	
Pandan	13	13	29	29	
San Miguel	10	10	48	48	
Viga	42	42	158	158	
Masbate	155	155	666	666	
Balud	45	45	161	161	
City of Masbate (capital)	104	104	475	475	
Monreal	6	6	30	30	
Sorsogon	490	490	1,733	1,733	
Irosin	25	25	104	104	
Magallanes	1	1	6	6	
Prieto Diaz	262	262	904	904	





	TOTAL DISPLACED SERVED				
REGION / PROVINCE / MUNICIPALITY	Famil		Perso		
	Total Fa		Total Pe		
	CUM	NOW	CUM	NOW	
City of Sorsogon (capital)	202	202	719	719	
REGION VI	6,050	5,367	24,802	22,574	
Aklan	1,490	1,219	7,132	6,379	
Banga	12	12	45	45	
Kalibo (capital)	598	695	2,262	2,648	
Libacao	135	135	550	550	
Madalag	193	193	715	715	
New Washington	173	89	639	383	
Malinao	24	24	85	85	
Numancia	355	71	2,836	1,953	
Antique	311	311	1,071	1,071	
San Jose (capital)	114	114	432	432	
Tobias Fornier (Dao)	67	67	267	267	
Valderrama	42	42	158	158	
Culasi	88	88	214	214	
Capiz	1,978	1,566	7,311	5,836	
Cuartero	366	366	1,557	1,557	
Dao	228	228	777	777	
lvisan	36	36	135	135	
Jamindan	74	74	230	230	
Ma-ayon	6	6	21	21	
Panay	35	35	114	114	
Pilar	5	5	16	16	
Pontevedra	381	381	1,290	1,290	
President Roxas	21	21	80	80	
Sapi-an	10	10	32	32	
Sigma	130	130	500	500	
Tapaz Iloilo	686 1,107	274	2,559 3,831	1,084	
		1,107		3,831 11	
Dingle	3	3	11		
City of Passi Pototan	869	869	2,986	2,986	
	12	12	40	40	
San Dionisio	<u>30</u> 29	30 29	110 117	110	
San Enrique	164	29 164	567	<u>117</u> 567	
Sara		1,164			
Negros Occidental	1,164		5,457	5,457 305	
Bacolod City (capital) Calatrava	73 755	73 755	305 3,775	3,775	
San Carlos City	334	334	1,361	1,361	
City of Sipalay	2	2	1,301	1,301	
REGION VII	406	203	1,699	889	
Cebu	149	43	680	173	
Asturias	149		7		
Balamban	10	1	81	1	
Bantayan	10	- 1	81 4	- 4	
Cebu City (capital)	5	5	4 16	16	
Compostela	14	5 14	62	62	
Consolacion	3	3	9	9	
Liloan	18	-	9 95	- 9	
Mandaue City	64	-	95 281	-	
Mandaue City Minglanilla	<u> </u>	- 8	<u>281</u> 46	- 46	
San Francisco		0		40	
Toledo City	13 12	- 11	35 44	35	
Negros Oriental	257	160	1,019	716	
		100			





	TOTAL DISPLACED SERVED				
	Families		Persons		
REGION / PROVINCE / MUNICIPALITY	Total Fa	milies	Total Persons		
	CUM	NOW	CUM	NOW	
REGION VIII	166	166	677	677	
Biliran	25	25	103	103	
Almeria	15	15	58	58	
Biliran	2	2	10	10	
Maripipi	8	8	35	35	
Leyte	57	57	181	181	
Abuyog	48	48	152	152	
Bato	9	9	29	29	
Northern Samar	84	84	393	393	
Catarman (capital)	34	34	149	149	
Lope de Vega	50	50	244	244	
REGION IX	445	445	2,225	2,225	
Zamboanga del Sur	445	445	2,225	2,225	
Zamboanga City	445	445	2,225	2,225	
REGION XII	58	58	114	114	
North Cotabato	58	58	114	114	
Midsayap	58	58	114	114	
CARAGA	381	381	1,545	1,545	
Agusan del Norte	110	110	466	466	
Butuan City (capital)	110	110	466	466	
Dinagat Island	11	11	31	31	
Cagdianao	2	2	8	8	
San Jose (capital)	9	9	23	23	
Surigao del Norte	260	260	1,048	1,048	
Bacuag	3	3	8	8	
Claver	17	17	52	52	
Del Carmen	20	20	81	81	
Mainit	7	7	24	24	
Malimono	15	15	59	59	
Placer	61	61	141	141	
Surigao City (capital)	137	137	683	683	

Source: DSWD FOs

IV. Damaged Houses

A total of **108 houses** were damaged; of which, **54** are **totally damaged** and **54** are **partially damaged** in **Regions VI**, **VII**, **VII**, **XII**, and **Caraga** (see Table 5).

Table 5. Number of Damaged Houses					
REGION / PROVINCE / MUNICIPALITY	NO. OF	NO. OF DAMAGED HOUSES			
REGION / PROVINCE / MONICIPALITY	Total	Totally	Partially		
GRAND TOTAL	108	54	54		
REGION VI	1	-	1		
lloilo	1	-	1		
San Dionisio	1	-	1		
REGION VII	2	-	2		
Cebu	2	-	2		
Consolacion	2	-	2		
REGION VIII	15	15	-		
Leyte	15	15	-		
Bato	15	15	-		
REGION XII	86	37	49		
North Cotabato	45	15	30		

Table 5. Number of Damaged Houses





REGION / PROVINCE / MUNICIPALITY	NO. OF	NO. OF DAMAGED HOUSES			
REGION / PROVINCE / MUNICIPALITY	Total	Totally	Partially		
Pigkawayan	45	15	30		
Sultan Kudarat	41	22	19		
Kalamansig	41	22	19		
CARAGA	4	2	2		
Agusan del Norte	3	2	1		
Butuan City (capital)	3	2	1		
Surigao del Norte	1	-	1		
Claver	1	-	1		

Source: DSWD FOs

V. Cost of Humanitarian Assistance Provided

A total of ₱4,137,026.95 worth of assistance was provided to the affected families; of which, ₱3,413,089.95 from the DSWD, ₱722,337.00 from the Local Government Unit (LGU), and ₱1,600.00 from the Non-Government Organizations (NGOs) (see Table 6).

REGION / PROVINCE /		COST OF ASSISTANCE				
MUNICIPALITY	DSWD	LGU	NGOs	OTHERS	GRAND TOTAL	
GRAND TOTAL	3,413,089.95	722,337.00	1,600.00	-	4,137,026.95	
REGION V	538,665.00	71,305.00	-	-	609,970.00	
Albay	307,720.00	-	-	-	307,720.00	
Camalig	307,720.00	-	-	-	307,720.00	
Camarines Norte	206,258.00	-	-	-	206,258.00	
Daet (capital)	32,344.00	-	-	-	32,344.00	
Vinzons	173,914.00	-	-	-	173,914.00	
Camarines Sur	-	27,000.00	-	-	27,000.00	
Del Gallego	-	27,000.00	-	-	27,000.00	
Catanduanes	24,687.00	-	-	-	24,687.00	
Viga	24,687.00	-	-	-	24,687.00	
Sorsogon	-	44,305.00	-	-	44,305.00	
Matnog	-	44,305.00	-	-	44,305.00	
REGION VI	2,236,697.00	612,032.00	1,600.00	-	2,850,329.00	
Aklan	1,006,000.00	25,900.00	-	-	1,031,900.00	
Kalibo (capital)	474,600.00	-	-	-	474,600.00	
Libacao	339,000.00	-	-	-	339,000.00	
Madalag	192,400.00	-	-	-	192,400.00	
New Washington	-	25,900.00	-	-	25,900.00	
Antique	261,312.00	-	-	-	261,312.00	
Tobias Fornier (Dao)	20,812.00	-	-	-	20,812.00	
Culasi	240,500.00	-	-	-	240,500.00	
Capiz	447,078.00	8,940.00	-	-	456,018.00	
Dao	35,778.00	-	-	-	35,778.00	
Sigma	144,300.00	-	-	-	144,300.00	
Tapaz	267,000.00	8,940.00	-	-	275,940.00	
lloilo	196,800.00	574,892.00	1,600.00	-	773,292.00	
City of Passi	196,800.00	528,352.00	1,600.00	-	726,752.00	
Pototan	-	5,040.00	-	-	5,040.00	
Sara	-	41,500.00	-	-	41,500.00	
Negros Occidental	325,507.00	2,300.00	-	-	327,807.00	
Calatrava	153,300.00	-	-	-	153,300.00	
San Carlos City	172,207.00	-	-	-	172,207.00	
City of Sipalay	-	2,300.00	-	-	2,300.00	

Table 6. Cost of Assistance Provided to Affected Families / Persons





REGION / PROVINCE /		COST OF ASSISTANCE				
MUNICIPALITY	DSWD	LGU	NGOs	OTHERS	GRAND TOTAL	
REGION VII	134,275.00	-	-	-	134,275.00	
Negros Oriental	134,275.00	-	-	-	134,275.00	
City of Guihulngan	134,275.00	-	-	-	134,275.00	
REGION IX	503,452.95	-	-	-	503,452.95	
Zamboanga del Sur	503,452.95	-	-	-	503,452.95	
Zamboanga City	503,452.95	-	-	-	503,452.95	
CARAGA	-	39,000.00	-	-	39,000.00	
Agusan del Norte	-	39,000.00	-	-	39,000.00	
Butuan City (capital)	-	39,000.00	-	-	39,000.00	

Source: DSWD FOs

VI. Response Actions and Interventions

			TOTAL		
	STANDBY	FAMILY FOOI	D PACKS (FFPs)	OTHER FOOD	STANDBY
OFFICE	FUNDS	QUANTITY	TOTAL COST	AND NON- FOOD ITEMS (FNIs)	FUNDS & STOCKPILE
TOTAL	445,291,995.05	579,248	365,194,132.80	701,714,254.57	1,512,200,382.42
DSWD CO	372,572,034.48	-	-	-	372,572,034.48
NRLMB NROC	-	43,486	32,920,348.00	128,136,635.94	161,056,983.94
NRLMB VDRC	-	30,829	19,118,265.00	39,623,600.00	58,741,865.00
DSWD FO I	5,082,232.51	28,441	18,165,764.20	35,679,620.40	58,927,617.11
DSWD FO II	5,623,408.00	21,255	12,549,514.00	16,292,127.17	34,465,049.17
DSWD FO III	5,000,000.00	24,421	15,187,109.92	20,186,430.20	40,373,540.12
DSWD FO CALABARZON	5,000,000.00	29,749	18,783,116.45	38,144,606.92	61,927,723.37
DSWD FO MIMAROPA	6,679,719.78	35,179	24,625,300.00	39,550,237.21	70,855,256.99
DSWD FO V	5,000,000.00	37,578	23,143,829.70	44,452,577.87	72,596,407.57
DSWD FO VI	-	46,388	25,019,479.00	27,373,069.00	52,392,548.00
DSWD FO VII	5,000,000.00	36,105	21,424,250.00	49,675,489.92	76,099,739.92
DSWD FO VIII	5,000,064.85	35,889	21,022,245.90	27,715,864.58	53,738,175.33
DSWD FO IX	5,000,000.00	33,356	18,228,720.44	43,794,770.30	67,023,490.74
DSWD FO X	5,243,500.50	21,782	15,166,468.00	32,831,471.71	53,241,440.21
DSWD FO XI	5,090,000.00	25,403	16,155,367.00	39,023,484.30	60,268,851.30
DSWD FO XII	5,000,969.85	15,231	9,684,340.00	29,748,270.25	44,433,580.10
DSWD FO CARAGA	-	25,662	17,029,428.00	31,526,732.71	48,556,160.71
DSWD FO NCR	5,000,000.00	23,163	13,388,214.00	4,985,121.18	23,373,335.18
DSWD FO CAR	5,000,065.08	65,331	43,582,373.19	52,974,144.91	101,556,583.18

a. Stockpile and Standby Funds

Note: The Inventory Summary is as of 29 October 2022, 12MN. Replenishment of standby funds for DSWD FOs VI and Caraga is being processed.

Source: DSWD-DRMB and DSWD-NRLMB

1. Standby Funds

- ₱372.57 million Quick Response Fund (QRF) at the DSWD Central Office.
- ₱72.72 million available in DSWD FOs which may support the relief needs of the displaced families due to Severe Tropical Storm "Paeng" through inter-FO augmentation.

2. Prepositioned FFPs and Other Relief Items





- 74,315 FFPs available in Disaster Response Centers; of which, 43,486 FFPs are at the National Resource Operations Center (NROC), Pasay City and 30,829 FFPs are at the Visayas Disaster Resource Center (VDRC), Mandaue City.
- 504,933 FFPs in DSWD FOs which may support the relief needs of the displaced families due to Severe Tropical Storm "Paeng" through inter-FO augmentation.
- ₱701.71 million worth of other FNIs at NROC, VDRC, and DSWD FO warehouses.

a. Food and Non-food Items (FNIs)

DSWD FO I

DATE	ACTIVITIES
28 October 2022	 Community volunteers were mobilized to help in the continuous production of FFPs at the DSWD Regional Warehouse in Biday, City of San Fernando, La Union.

DSWD FO II

DATE	ACTIVITIES
28 October 2022	 Received initial 11,600 FFPs out of 40,000 FFPs requested from NRLMB, of which 5,000 FFPs unloaded to DSWD warehouse in Tuguegarao City, 3,300 in Lallo warehouse and 3,300 in Abulug warehouse respectively.

DSWD FO CALABARZON

DATE	ACTIVITIES
28 October 2022	 DSWD FO CALABARZON with the LGU of Gen. Luna, Quezon for the hauling and delivery of family food packs intended for the fisher folks whose livelihood were affected by Severe Tropical Storm Paeng. DSWD FO CALABARZON received and started processing the request for utilization of prepositioned Family Food Packs from the LGUs of Mulanay and Quezon in Quezon province.
	 DSWD FO CALABARZON directed the City Municipal Action Teams (CMATS) to visit and check all the LGU warehouses to ensure quality of the prepositioned FFPs DSWD FO CALABARZON coordinated with the National Resources and Logistics Management Bureau (NRLMB) to facilitate the delivery of the requested 2,000 FFPs for prepositioning at the FO warehouse in Dasmarinas City.

DSWD FO V

DATE	ACTIVITIES
28 October 2022	 DSWD FO V facilitated the provision of family food packs to the displaced families/persons in the provinces of Camarines Norte, Catanduanes, and Albay. DSWD FO V assisted in the provision of hot meals to stranded passengers in various ports in the Region.





DATE	ACTIVITIES
28 October 2022	 3,400 FFPs from the FO regional warehouse are ready for delivery to the Province of Aklan as augmentation for the affected families in the area. The LGU of Sipalay City, Negros Occidental provided hot meals to the affected families and individuals. The LGU of Tapaz, Capiz provided meals (lunch and dinner) to the affected families and individuals. DSWD FO VI, through the Quick Response Team (QRT) and in coordination with the City Social Welfare and Development Office (CSWDO) of the LGU of San Carlos City, Negros Occidental, distributed 337 FFPs to the affected families and individuals. DSWD FO VI, through the QRT and in coordination with the Municipal Social Welfare and Development Office (MSWDO) of the LGU of Tapaz, Capiz, distributed 200 FFPs to the affected families and individuals. DSWD FO VI continuously conducts production of FFFPs at the Regional Warehouse in Oton, Iloilo. DSWD FO VI continuously prepositions relief goods in strategic areas within the Region.

DSWD FO VII

DATE	ACTIVITIES
26 October 2022	 The LGU of Guihulngan, Negros Oriental provided family tents and relief items to the affected families due to flooding. The City Social Welfare Services (CSWS) of the LGU of Mandaue City provided the affected families with food packs (rice, noodles, water, and biscuits) and disaster kits. The Department of Social Welfare Services (DSWS) of the LGU of Cebu City provided hot meals to the affected families due to soil erosion. The LGU of Consolacion, Cebu extended immediate assistance to the affected families due to landslide.

DSWD FO IX

DATE	ACTIVITIES
28 October 2022	 DSWD FO IX transported 385 FFPS and 385 sleeping kits for distribution to the affected families.

b. Camp Coordination and Camp Management (CCCM)

DSWD FO CALABARZON

DATE	ACTIVITIES
28 October 2022	 DSWD FO CALABARZON ensured and reiterated the adherence to the guidelines of National Disaster Risk Reduction and Management Council (NDRRMC) on COVID-19 related health protocols inside evacuation centers. The EOC of DSWD FO CALABARZON coordinated with concerned LSWDOs of LGUs with existing evacuation centers to conduct profiling of IDPs and identify services and interventions needed by the displaced families.





DSWD FO VI

DATE	ACTIVITIES
28 October 2022	 DSWD FO VI provided technical assistance to San Carlos City, Negros Occidental on the Management of Evacuation Centers.

DSWD FO VII

DATE	ACTIVITIES
28 October 2022	 DSWD FO VII personnels in coordination with the LGU of Guihulngan through its CSWD Office continuously attending and monitoring the needs of the IDPs in the area. 119 individuals stranded in the ports of Hagnaya, San Remegio, Danao City and Terminal Carmen were transferred to Hagnaya Integrated School. Food provision is also ensure and provided by the LGU.

c. Other Activities

DSWD-DRMB

DATE	ACTIVITIES
28 October 2022	 The Disaster Response Management Bureau (DRMB) attended the NDRRMOC briefing to discuss updates relative to STS Paeng response operations. The DRMB attended and facilitated the virtual meeting with the DSWD FOs presided by the SWD Secretary Erwin T. Tulfo to discuss response operations relative to STS Paeng. All DRMB QRT and emergency equipment are on standby and ready for deployment. The DRMB closely coordinates with the concerned Field Offices for significant disaster response updates.

DSWD-NRLMB

DATE		ACTIV	/ITIES			
	 augmentation. DSWD-NRLMB f monitoring t monitoring requests; coordination logistical su conducted c 	continuously facilitated the fol he level of FNIS of dispatched of with logistics	repacks llowing: inventory; goods and partners a ning; and	facilitati	on of	U U

DSWD FO NCR

DATE	ACTIVITIES
27 October 2022	 The Quick Response Teams (QRTs) of DSWD FO NCR are activated and on standby to respond to any eventualities. DSWD FO NCR continuously monitors weather conditions and other emergencies through coordination of Disaster Response Management Division (DRMD) and Quick Response Teams (QRTs) with the LGUs.





DSWD-FO CAR

DATE	ACTIVITIES
28 October 2022	• DSWD FO CAR DRMD QRT 7 renders duty at the Regional
	Operation Center for monitoring and coordination of significant
	disaster updates to concerned offices.
	DSWD FO CAR ensured availability of FNIs at the DSWD FO CAR
	Regional and Satellite warehouses.
	• The Regional Quick Response Team (QRT) is activated for the
	monitoring of the weather system.
	• The Provincial QRTs are on standby and ready for deployment except
	for the Provincial SWAD Team in Abra which is already activated for
	the Mw 6.4 Earthquake Incident.

DSWD FO I

DATE	ACTIVITIES
27 October 2022	 DSWD FO I lead by Director Gopalan attended the agency briefing presided by SWD Secretary Erwin T. Tulfo and presented the FOs preparatory and response activities. DSWD FO I closely monitors the movement of Tropical Depression Paeng through DOST-PAGASA and in close coordination with the Regional Disaster Risk Reduction and Management Council (RDRRMC) 1. DSWD FO I Provincial Operations Offices (POOs) closely monitors LGUs that are prone to flooding and landslide for possible conduct of pre-emptive evacuation. DSWD FO I ensures the availability of FNIs including drinking water for possible augmentation to LGUs that may be affected by Tropical Depression Paeng.

DSWD FO II

DATE	ACTIVITIES
28 October 2022	 DSWD FO II attended the briefing presided by the SWD Secretary and presented the FOs preparedness measures report. DSWD FO II ensured that the Regional Quick Response Teams (QRTs), Social Welfare and Development (SWAD) Teams, and City/Municipal Action Teams (C/MATs) in the Region are on on-call/standby status and were advised to coordinate with the Local Disaster Risk Reduction and Management Councils (LDRRMCs) and Local Social Welfare and Development Offices (LSWDOs) for any concerns that need to be addressed. DSWD FO II ensured availability of FNIs at any given time.

DSWD-FO III

DATE	ACTIVITIES
28 October 2022	 DSWD FO III continuously monitors the prevailing weather system in the Region in coordination with DOST-PAGASA. The Regional and Provincial Quick Response Teams (QRTs) are on alert status and ready for deployment in case of any untoward incidents. DSWD FO III continuously conducts stockpiling and prepositioning of welfare goods at the provincial satellite warehouses.





DSWD-FO CALABARZON

ACTIVITIES
 DSWD FO CALABARZON closely coordinates with concerned LGUs and other offices for significant disaster updates on the affected families, relief efforts and assistance needed. The Emergency Operations Center of DSWD FO CALABARZON including the QRTs were placed on "RED" alert status to monitor the possible effects of the weather disturbance in the Region. The Regional and Provincial QRTs trained for Camp Coordination and Camp Management (CCCM), Rapid Damage Assessment and Needs Analysis (RDANA), Incident Command System (ICS), EOC Management, Emergency Telecommunication (ETC), and Pyschosocial Support Processing (PSSP) are placed on standby alert status and were advised to prepare for a possible deployment and disaster duty. The Local Social Welfare and Development Offices (LSWDOs) in identified flood, landslide, and storm surge-prone areas were advised to undertake pre-emptive evacuation, when necessary. The members of the Regional Response Cluster were advised to ensure resources are available should the need arise. The DSWD FO CALABARZON closely coordinates with the Regional Disaster Risk Reduction and Management Council (RDRRMC) IV-A Operations Center and Provincial Risk Reduction and Management Councils (PDRRMCs) for any updates relative to the weather

DSWD-FO MIMAROPA

DATE	ACTIVITIES
28 October 2022	 547 Families or 2,361 persons preemptively evacuated and are taking temporary shelter in 75 ECs while 94 Families or 325 persons preemptively evacuated to their relatives or friends in MIMAROPA. DSWD FO MIMAROPA attended the 2nd Pre-Disaster Risk Assessment (PDRA) at the Regional Level with Emergency Preparedness and Response Protocol: CHARLIE. DSWD FO MIMAROPA issued a Memorandum relative to the activation of the MIMAROPA Response Cluster for coordination and response mechanism. The Regional, Provincial, City, and Municipal Quick Response Teams (QRTs) together with the special projects staff are activated on a 24/7 basis to respond to any untoward incident and eventualities that may be reported. DSWD FO MIMAROPA closely coordinates with the Office of Civil Defense (OCD) and Regional Disaster Risk Reduction and Management Council (RDRRMC) MIMAROPA for any updates in areas that may be affected by STS Paeng. DSWD FO MIMAROPA ensures adherence to the guidelines of National Disaster Risk Reduction and Management Council (NDRRMC) on COVID-19 Preparedness Measures for the anticipated rainy season.

DSWD FO V

DATE	ACTIVITIES
28 October 2022	 DSWD FO V QRT Delta and SWADT in six (6) Provinces in the Region are on RED alert status. DSWD FO V continuously monitored weather updates and other pertinent disaster information.





DATE	ACTIVITIES	
	 DSWD FO V continuously conducts prepositioning of goods to satellite and LGU warehouses. DSWD FO V through the Regional Resource Operation Section (RROS) ensured the availability of FFPs and non-food items as needed. 	

DSWD FO VI

DATE	ACTIVITIES
28 October 2022	 DSWD FO VI provide d cash assistance to the 6 individuals who are stranded passengers in port san Pedro, lloilo City. DSWD FO VI Director Nochete joined and provided updates on the effects of STS Paeng in western Visayas during the briefing presided by the SWD Secretary Erwin T. Tulfo All Regional, Provincial, City, and Municipal Quick Response Teams (QRTs) are on standby and ready for augmentation when needed. The Rapid Damage Assessment and Needs Analysis (RDANA) Team composed of trained QRTs is ready to be deployed when needed. DSWD FO VI continuously monitors weather updates through DOST-PAGASA and disseminates the same to all QRTs. DSWD FO VI instructed the QRTs to monitor their respective areas of responsibility (AORs) and immediately report any disaster-related incidents. DSWD FO VI closely coordinates with the LGUs for any reports on affected populations.

DSWD FO VII

DATE	ACTIVITIES
28 October 2022	 DSWD FO VII Emergency Operations Center is activated, hence the QRT will render duty to closely monitor and coordinate with concerned LGUs relative to the effects of STS Paeng. DSWD FO VII closely coordinates with the Local Social Welfare and Development Office (LSWDO) of the LGU of Guihulngan, Negros
	Oriental for the augmentation of prepositioned goods.

DSWD FO VIII

DATE		ACTIVITIES
28 October 2022	•	DSWD FO VIII Officials, QRT members, and other key personnel
		were convened together with DSWD Secretary Erwin T. Tulfo for a
		situational reporting relative to STS Paeng.
	٠	DSWD FO VIII Sub-Field Offices, QRTs, and C/MATs are activated.
	٠	DSWD FO VIII maintains coordination with VDRC for possible
		requests of relief augmentation.
	٠	DSWD FO VIII continuously monitors the weather situation in the
		Region through updates from DOST-PAGASA and coordination with
		SWADTs and DRMD staff in the provinces.
	٠	DSWD FO VIII has an ongoing procurement of raw materials in
		preparation for the production of FFPs.

DSWD FO IX

DATE	ACTIVITIES
28 October 2022	 DSWD FO IX ensures coordination with the Response Cluster member agencies for logistical support to immediately respond to the affected families and communities.





DATE	ACTIVITIES
	 All C/MATs and QRTs are on standby for any possible deployment to any imminent disaster and were instructed to immediately validate and assess situations for possible relief augmentation. DSWD FO IX conducted assessment of affected families at Ayala Gymnasium, Tulungatung covered court, and Talisayan Elementary School in Zamboanga City
	 DSWD FO IX immediately conducted assessment of the needs of the affected families in Barangays Ayala and Tulungatung, Zamboanga City.

DSWD FO X

DATE	ACTIVITIES
26 October 2022	 DSWD FO X continuously monitors the weather condition through DOST-PAGASA and in close coordination with the Social Welfare and Development (SWAD) Team Leaders, Local Disaster Risk Reduction and Management Offices (LDRRMOs), and Local Social Welfare and Development Offices (LSWDOs) in the Region. DSWD FO X attended the Pre-Disaster Risk Assessment (PDRA) Meeting for STS Paeng and Shear Line. Based on the agreement, the Regional Disaster Risk Reduction and Management Council (RDRRMC) 10 shall activate BRAVO Protocol and maintain BLUE alert status.
25 October 2022	 DSWD FO X continuously coordinates with concerned offices for significant disaster updates. DSWD FO X ensures availability of FNIs at the DSWD FO X Regional and Satellite Warehouses.

DSWD FO XII

	-
DATE	ACTIVITIES
28 October 2022	 DSWD FO XII closely coordinates with the Local Disaster Risk Reduction and Management Offices (LDRRMOs) and Local Social Welfare and Development Offices (LSWDOs) in the Region for significant updates relative to STS Paeng. DSWD FO XII conducted ocular validation in Midsayap, Pigcawayan, and Libungan in Cotabato. DSWD FO XII activated the CCCM, IDP Protection, and FNI Clusters. DSWD FO XII continuously conducts production of FFPs. DSWD FO XII attended the PDRA initiated by the OCD XII. DSWD FO XII coordinated with the Armed Forces of the Philippines (AFP) Reserve Command for possible logistics support. DSWD FO XII convened the Regional Response Cluster.

DSWD FO Caraga

DATE	ACTIVITIES
28 October 2022	 DSWD FO Caraga through the Disaster Response Management Division (DRMD) continuously monitors the weather condition in the Region. DSWD FO Caraga constantly coordinates with the Local Social Welfare and Development Offices (LSWDOs) to get updates on the situation in their respective localities in relation to the effects of the STS Paeng. DSWD FO Caraga QRTs are activated to render duty at the Emergency Operations Center. DSWD FO Caraga QRTs were on standby for possible deployment.





DATE	ACTIVITIES
	 DSWD FO Caraga attended the Pre-Disaster Risk Assessment / Emergency Response Preparedness (PDRA/ERP) Core Group Meeting spearheaded by the OCD.





VII. Photo Documentation

28 OCTOBER 2022

DSWD National Resource Logistics and Management Bureau (NRLMB) facilitates the loading of family food packs for onward delivery to the Regions affected by the onslaught of Tropical Storm Paeng.



28 OCTOBER 2022

DSWD National Resource Logistics and Management Bureau (NRLMB) facilitates the loading of non-food items for onward delivery to the Regions affected by the onslaught of Tropical Storm Paeng.







DSWD National Resource Logistics and Management Bureau (NRLMB) facilitates the production of family food packs as resource augmentation to the Regions affected by the onslaught of Tropical Storm Paeng.



28 OCTOBER 2022

DSWD National Resource Logistics and Management Bureau (NRLMB) facilitates the unloading of drinking water donated by Maynilad for onward delivery to the Regions affected by the onslaught of Tropical Storm Paeng.







DSWD Field Office VII assists in the distribution of bottled water and family food packs from the City Government of Guihulngan City to families affected by Tropical Storm Paeng.



28 OCTOBER 2022

DSWD Field Office VII assists in the installation of modular tents for families affected by Tropical Storm Paeng in Barangay Pajo, Lapu Lapu City.







DSWD Field Office VI together with City/Municipality Action Team, in coordination with the MSWDO, facilitates the hauling of family food packs as resource augmentation to LGU Culasi, Antique.



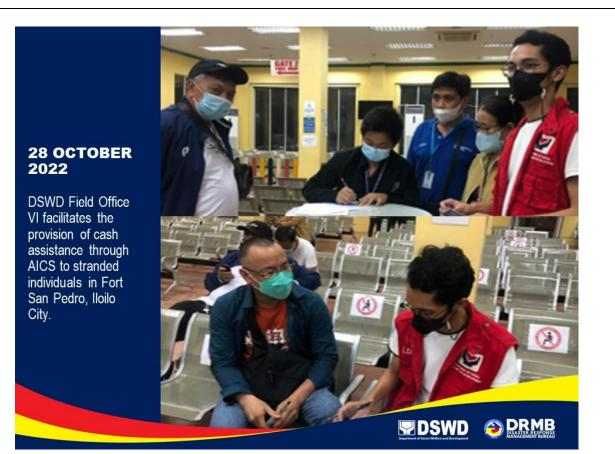
28 OCTOBER 2022

DSWD Field Office VI together with City/Municipality Action Team, in coordination with the MSWDO, distributes family food packs to families affected by Tropical Storm Paeng in Tobias Fornier, Antique.









DSWD Field Office VI together with City/Municipality Action Team, in coordination with the MSWDO, facilitates the hauling of family food packs as relief augmentation to LGU Kalibo, Aklan.







DSWD Field Office VI together with City/Municipality Action Team, in coordination with the MSWDO, distributes family food packs to families affected by Tropical Storm Paeng in Dao, Capiz.



28 OCTOBER 2022

DSWD Field Office VI together with City/Municipality Action Team and PNP, in coordination with the MSWDO, distributes family food packs to families affected by Tropical Storm Paeng in Tapaz, Capiz.







DSWD Field Office V facilitates the distribution of family food packs to displaced families currently staying at different evacuation centers in Vinzons, Camarines Norte.



28 OCTOBER 2022

DSWD Field Office V facilitates the distribution of family food packs to families and individuals who were stranded at Pasacao Port, Camarines Sur.







DSWD Field Office V facilitates the profiling and distribution of family food packs to Internally Displaced Persons (IDPs) in Barangay Quitang and Bahay, Pasacao, Camarines Sur.



28 OCTOBER 2022

DSWD Field Office V facilitates the distribution of family food packs to Internally Displaced Persons (IDPs) currently staying at different Evacuation Centers in Daet Camarines Norte.







DSWD Field Office MIMAROPA monitors the situation of stranded individuals who are currently staying inside the covered court near the Port area in San Agustin and Romblon, Romblon due to the onslaught of Tropical Storm Paeng



The Disaster Response Operations Monitoring and Information Center (DROMIC) of the DSWD-DRMB is closely monitoring the effects of Severe Tropical Storm "Paeng" and in close coordination with the concerned DSWD Field Offices for significant disaster response updates and assistance provided.

Prepared by:

Released by:

LESLIE R. JAWILI AARON JOHN B. PASCUA PHIL JOBERT A. ZALDIVAR JAN ERWIN ANDREW I. ONTANILLAS RODEL V. CABADDU