



DSWD DROMIC Preparedness for Response Report #4 on the Super Typhoon (STY) "Betty" (Mawar)

as of 28 May 2023, 6PM

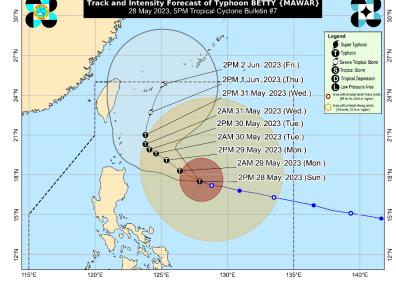
Situation Overview

Issued on 28 May 2023 at 5PM, "Betty" slightly weakens and is now moving West Northwestward over the Philippine Sea East of Northern Luzon

HAZARDS AFFECTING LAND AREAS

Heavy Rainfall Outlook

- Forecast accumulated rainfall from tomorrow afternoon to Tuesday afternoon
 - 100-200 mm: The eastern portion of Babuyan Islands and the northeastern portion of mainland Cagayan.



- o 50-100 mm: Batanes, the northwestern portion of mainland Cagayan, and the northern portions of Ilocos Norte and Apayao.
- Forecast accumulated rainfall from Tuesday afternoon to Wednesday afternoon
 - Greater than 200 mm: Batanes, Babuyan Islands, and the northern portion of Ilocos Norte
 - 100-200 mm: The northern portion of mainland Cagayan, the rest of Ilocos Norte, Ilocos Sur, La Union, Abra, and Benguet
 - o 50-100 mm: Pangasinan and the rest of Cordillera Administrative Region and mainland Cagayan.
- Forecast accumulated rainfall from Wednesday afternoon to Thursday afternoon
 - Greater than 200 mm: Batanes, Ilocos Sur, the northern portion of La Union, and the northern portion of Benguet
 - 100-200 mm: Babuyan Islands, Ilocos Norte, Abra, and the rest of La Union and Benguet
 - 50-100 mm: The northern portion of mainland Cagayan, Pangasinan, and the rest of Cordillera Administrative Region

In addition, Typhoon BETTY will also enhance the Southwest Monsoon this week:

- Tomorrow: Monsoon rains are possible over the western portions of MIMAROPA and Western Visayas
- Tuesday: Monsoon rains are likely over the western portions of CALABARZON, MIMAROPA, and Western Visayas
- Wednesday: Monsoon rains are likely over Western Visayas and the western portions of Central and Southern Luzon





Under these conditions, flooding and rain-induced landslides are likely, especially in areas that are highly or very highly susceptible to these hazard as identified in hazard maps and in localities that experienced considerable amounts of rainfall for the past several days.

Severe Winds

- Minimal to minor impacts caused by strong winds (i.e., strong breeze to near gale strength) are possible within any of the areas where Tropical Cyclone Wind Signal No.1 is currently in effect. Such conditions may begin tonight or tomorrow.
- Wind Signal No. 2 remains the most likely highest wind signal that will be hoisted, while Wind Signal No. 3 remains the reasonable worst-case scenario.
- The enhanced Southwest Monsoon may also bring occasionally gusts reaching strong breeze to near gale strength beginning tonight or tomorrow morning over most of Visayas, the eastern portion of Central Luzon, the eastern and southern portion of Southern Luzon, and the northern portion of Mindanao. The western portion of Luzon may also experience similar conditions beginning on Tuesday or Wednesday.

HAZARDS AFFECTING COASTAL WATERS

 Under the influence of BETTY, a marine gale warning remains in effect over the northern and eastern seaboards of Northern Luzon, eastern seaboards of Central and Southern Luzon, and the eastern seaboards of Visayas and Mindanao. For more information, refer to Gale Warning #3 issued at 5:00 PM today.

TRACK AND INTENSITY OUTLOOK

- BETTY will move west northwestward or northwestward for the next 36 hours while gradually decelerating. The typhoon will likely become slow-moving to almost stationary by Tuesday while over the waters east of Batanes. It will then move northward or north northeastward by mid Wednesday towards the sea east of Taiwan.
- This typhoon will likely remain as a typhoon throughout the forecast period, although it is expected to gradually weaken until Tuesday. Afterwards, increasingly unfavorable environment while moving northward or north northeastward on Wednesday or Thursday will result in a faster weakening rate. BETTY may be downgraded to severe tropical storm category on Thursday.

The center of the eye of Typhoon BETTY was estimated based on all available data at 630 km East of Tuguegarao City, Cagayan (17.6°N, 127.7°E) moving West Northwestward at 15 km/h with maximum sustained winds of 165 km/h near the center and gustiness of up to 205 km/h.

Source: DOST-PAGASA Daily Weather Bulletin





Predictive Analytics for Humanitarian Response (PAHR)

Based on the Global Spectral Model (GSM) & Weather Research and Forecasting (WRF) Accumulated Forecast Rainfall initialized on **28 May 2023 at 8AM**, the PAHR results show that 1,099,227 families (PSA) or 127,331 poor families (Listahanan) in Regions I, II, III, CALABARZON, MIMAROPA, V, VI, VII, VIII, NCR, and CAR may be affected by STY Betty. Hence, it is important to note that the model based its list of affected areas during the time at which the forecast was initialized.

Figure 1. Accumulated Rainfall of at Least 100mm for the Next 120 Hours (GSM) and 150mm for the Next 72 Hours (WRF)

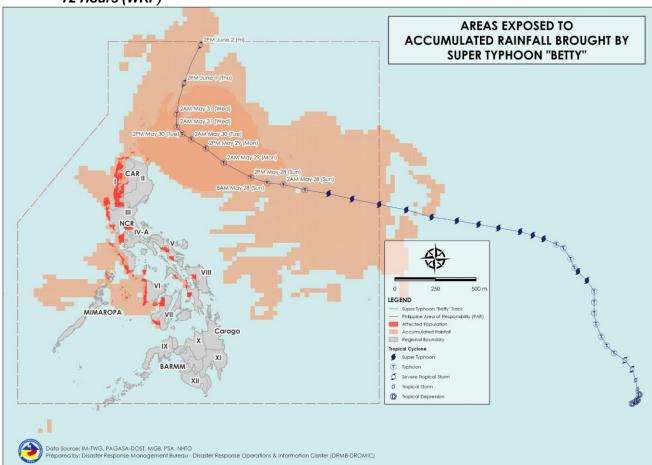


Table 1. FFP Requirement based on the PAHR Results

REGION	POPULATION (PSA)		POOR FAMILIES (LISTAHANAN)		TOTAL FFPs
REGION	NO. OF INDIVIDUALS	FFP REQUIREMENT*	NO. OF FAMILIES	FFP REQUIREMENT	PREPOSITIONED***
TOTAL	5,503,727	1,099,227	127,331	127,331	679,824
NCR**	1,276,980	255,308	3,361	3,361	51,821
CAR	705,794	141,062	13,572	13,572	39,580
ABRA	107,810	21,540	4,949	4,949	
APAYAO	1,439	287	125	125	
BENGUET	567,489	113,424	7,107	7,107	
KALINGA	2,891	573	261	261	
MOUNTAIN PROVINCE	26,165	5,238	1,130	1,130	
REGION I	1,163,144	232,112	25,197	25,197	48,667
ILOCOS NORTE	151,576	30,221	2,022	2,022	





RECION	POPULATION (PSA)		POOR FAMILIES (LISTAHANAN)		TOTAL FFPs
REGION	NO. OF INDIVIDUALS	FFP REQUIREMENT*	NO. OF FAMILIES	FFP REQUIREMENT	PREPOSITIONED***
ILOCOS SUR	184,239	36,699	3,978	3,978	
LA UNION	149,577	29,805	3,084	3,084	
PANGASINAN	677,752	135,387	16,113	16,113	
REGION II	10,296	2,065	523	523	81,681
CAGAYAN	8,574	1,721	360	360	
NUEVA VIZCAYA	1,722	344	163	163	
REGION III	485,709	96,864	3,023	3,023	40,869
BATAAN	12,588	2,502	315	315	
BULACAN	265,587	52,944	430	430	
ZAMBALES	207,534	41,418	2,278	2,278	
CALABARZON	683,264	136,364	3,003	3,003	53,629
BATANGAS	174,636	34,891	1,597	1,597	
CAVITE	66,502	13,161	493	493	
QUEZON	15	3	-	-	
RIZAL	442,111	88,309	913	913	
MIMAROPA	225,768	45,123	16,806	16,806	84,947
OCCIDENTAL MINDORO	181,932	36,356	13,802	13,802	
ORIENTAL MINDORO	6,445	1,287	737	737	
PALAWAN	16,544	3,310	838	838	
ROMBLON	20,847	4,170	1,429	1,429	
REGION V	235,756	47,106	13,795	13,795	46,833
ALBAY	20,647	4,113	1,560	1,560	·
CAMARINES SUR	159,776	31,931	7,548	7,548	
MASBATE	12,893	2,581	1,028	1,028	
SORSOGON	42,440	8,481	3,659	3,659	
REGION VI	405,718	81,073	22,083	22,083	73,061
AKLAN	8,791	1,749	365	365	
ANTIQUE	113,695	22,794	9,388	9,388	
GUIMARAS	19,960	3,989	1,257	1,257	
ILOILO	11,656	2,327	408	408	
NEGROS OCCIDENTAL	251,616	50,214	10,665	10,665	
REGION VII**	144,388	28,847	18,741	18,741	110,812
NEGROS ORIENTAL	144,388	28,847	18,741	18,741	,
REGION VIII	166,910	33,303	7,227	7,227	47,924
BILIRAN	6,266	1,254	119	119	•
LEYTE	115,197	22,968	2,976	2,976	
SAMAR (WESTERN SAMAR)	45,447	9,081	4,132	4,132	

Note: * Number of family composed five (5) members

Status of Prepositioned Resources: Stockpile and Standby Funds

The DSWD Central Office (CO), Field Offices (FOs), and National Resource Operations Center (NROC) have stockpiles and standby funds amounting to ₱2,042,994,719.71 with breakdown as follows (see Table 1):

a. Standby Funds

A total of **P505,032,667.91 standby funds** in the CO and FOs. Of the said amount, **P431,708,985.19** is the available **Quick Response Fund (QRF)** in the CO.

^{**} Total number of prepositioned FFPs includes NROC/VDRC stockpile

^{***} Prepositioned FFPs as of 28 May 2023, 4PM





b. Stockpiles

A total of 892,866 family food packs (FFPs) amounting to ₱564,017,284.80, other food items amounting to ₱185,422,165.86, and non-food items (NFIs) amounting to ₱788,522,601.14 are available

Table 2. Available Stockpiles and Standby Funds

	bie Stockpiles	una otana.	•	CKPILE		TOTAL
OFFICE	STANDBY FUNDS		OOD PACKS FPs)	OTHER FOOD ITEMS	NON-FOOD RELIEF ITEMS	TOTAL STANDBY FUNDS & STOCKPILE
		QUANTITY	TOTAL COST	TOTAL COST	TOTAL COST	STOCKFILE
TOTAL	505,032,667.91	892,866	564,017,284.80	185,422,165.86	788,522,601.14	2,042,994,719.71
DSWD CO	431,708,985.19		-	-	-	431,708,985.19
NRLMB NROC	-	47,989	25,380,315.60	12,542,794.31	161,439,132.56	199,362,242.47
NRLMB VDRC	-	59,542	37,229,360.48	28,168,159.11	11,519,291.50	76,916,811.09
DSWD FO I	4,360,000.00	48,667	36,628,844.10	8,847,495.25	65,030,233.11	114,866,572.46
DSWD FO II	3,576,266.28	81,681	26,559,445.00	4,656,355.59	34,559,858.75	69,351,925.62
DSWD FO III	5,000,000.00	40,869	27,020,349.31	3,749,878.25	52,083,885.16	87,854,112.72
DSWD FO CALABARZON	5,492,710.00	53,629	33,885,407.45	3,445,432.00	33,802,281.30	76,625,830.75
DSWD FO MIMAROPA	5,000,000.00	84,947	37,644,300.00	6,196,125.00	26,369,958.21	75,210,383.21
DSWD FO V	5,000,000.00	46,833	31,161,188.96	8,733,574.82	36,859,261.47	81,754,025.25
DSWD FO VI	5,000,000.00	73,061	63,325,625.48	239,470.00	21,478,680.00	90,043,775.48
DSWD FO VII	2,776,058.24	51,270	30,653,584.40	13,506,727.87	40,871,717.27	87,808,087.78
DSWD FO VIII	3,658,750.00	47,924	28,922,152.00	1,541,580.60	38,774,106.58	72,896,589.18
DSWD FO IX	2,575,448.50	32,706	17,600,256.94	22,863,334.57	27,629,164.08	70,668,204.09
DSWD FO X	5,000,488.00	42,099	30,627,489.41	40,089,928.64	36,980,600.60	112,698,506.65
DSWD FO XI	5,000,000.00	58,842	49,715,347.96	13,814,251.61	38,791,696.56	107,321,296.13
DSWD FO XII	5,000,000.00	22,906	15,650,731.12	9,750,585.25	53,374,975.38	83,776,291.75
DSWD FO CARAGA	5,981,025.00	56,489	39,334,414.12	700,050.00	33,659,493.65	79,674,982.77
DSWD FO NCR	4,902,936.70	3,832	2,414,160.00	2,800,287.95	12,250,962.96	22,368,347.61
DSWD FO CAR	5,000,000.00	39,580	30,264,312.47	3,776,135.04	63,047,302.00	102,087,749.51

Note: The Inventory Summary is as of 28 May 2023, 4PM.

Source: DSWD-DRMB and DSWD-NRLMB

Situational Reports

a. Food and Non-food Items (FNIs)

DSWD FO CAR

DATE	SITUATIONS / ACTIONS UNDERTAKEN
28 May 2023	 DSWD FO CAR coordinated with the National Resource and Logistics Management Bureau (NRLMB) for the additional 10,500 FFPs to be delivered at the regional warehouse.

DSWD FO I

DATE	SITUATIONS / ACTIONS UNDERTAKEN
28 May 2023	• 7,500 FFPs from the requested 21,000 FFPs from NRLMB were already
	delivered and uploaded with the help of the Community Defense Center – 1 st Regional Community Defense Group and community volunteers.





27 May 2023	 21,000 FFPs from NRLMB are being hauled and will be prepositioned in different satellite warehouses in the Region. Out of the total requested FFPs, the following were already delivered and unloaded with the help of the Community Defense Center – 1st Regional Community Defense Group and community volunteers: 		
	LOCATION	NO. OF FFPs	
	DSWD FO I Regional Warehouse, Biday, City of San Fernando, La Union	1,500	
	DSWD FO I Regional Warehouse, Urayong, Bauang, La Union	1,500	
	DSWD FO I Satellite Warehouse, Tagudin, Ilocos Sur	2,500	
	DSWD FO I Satellite Warehouse, Vigan City, Ilocos Sur	500	

DSWD FO II

DATE	SITUATIONS / ACTIONS UNDERTAKEN
28 May 2023	DSWD FO II facilitated the unloading of 4,500 FFPs from NRLMB at the Abulug
	Satellite Warehouse and Lallo Satellite Warehouse.
25 May 2023	 850 FFPs were transported to the Province of Batanes by a C-130 aircraft of the Tactical Operations Group of Philippine Air Force (PAF) in collaboration with Joint Task Force (JTF) TALA, Philippine Coast Guard (PCG), Civil Aviation Authority of the Philippines (CAAP) – Tuguegarao, and Office of Civil Defense (OCD).

DSWD FO III

DATE	SITUATIONS / ACTIONS UNDERTAKEN
28 May 2023	 DSWD FO III continuously coordinates with the National Resource and Logistics Management Bureau (NRLMB) for the delivery of the remaining requested 7,000 FFPs. DSWD FO III facilitates the prepositioning of 3,000 FFPs in Dingalan, Aurora satellite warehouse where 1,305 FFPs are intended for distribution to the affected fishefolks of the said municipality due to the "No Sailing Policy" caused by the current weather disturbance.

DSWD FO MIMAROPA

DATE	
DATE	SITUATIONS / ACTIONS UNDERTAKEN
28 May 2023	DSWD FO MIMAROPA facilitated the distribution of FFPs to the families pre-
	emptively evacuated at Tumarbong Elementary School in Roxas, Palawan.
	DSWD FO MIMAROPA through the SWAD Team Palawan distributed FFPs to
	the families pre-emptively evacuated in Roxas, Palawan.
	DSWD FO MIMAROPA facilitates the loading of 1,000 FFPs intended for
	Cajidiocan, Romblon though Sealand Express.
27 May 2023	DSWD FO MIMAROPA has an ongoing distribution of FFPs to the families pre-
	emptively evacuated in Roxas, Palawan.
	DSWD FO MIMAROPA replenishes relief goods in the Municipalities of Rizal,
	Magsaysay, and Santa Cruz in Occidental Mindoro.
	• 1,000 FFPs are in transit from the National Resource and Logistics
	Management Bureau (NRLMB) to Lubang, Occidental Mindoro.
25 May 2023	The Local Government Unit (LGU) of Roxas, Palawan provided hot meals/food
	assistance to the families and individuals who were pre-emptively evacuated.
	10,500 FFPs were in transit from NRLMB to Puerto Princesa City warehouse
	as prepositioned relief goods.
	FFPs were hauled and delivered to the Municipalities of Dumaran, Quezon,
	Brooke's Point, Sofronio Española, Bataraza, Balabac, and Taytay in Palawan.





b. Camp Coordination and Camp Management (CCCM)

DSWD FO MIMAROPA

DATE	SITUATIONS / ACTIONS UNDERTAKEN
26 May 2023	DSWD FO MIMAROPA coordinated with the LGU of Roxas, Palawan and provided technical assistance and resource augmentation (TARA) to ensure adherence to CCCM guidelines on COVID-19 protocols and to support the immediate needs of the displaced families and individuals.
25 May 2023	The LGU of Roxas, Palawan proactively conducted a pre-emptive evacuation of families and individuals in hazard-prone areas.

DSWD FO VI

DATE	SITUATIONS / ACTIONS UNDERTAKEN
27 May 2023	 The LGUs of Hinobaan and Sipalay City in Negros Occidental and Patnongon in Antique facilitated pre-emptive evacuation of families and individuals in hazard-prone areas.

DSWD FO VII

DATE	SITUATIONS / ACTIONS UNDERTAKEN
28 May 2023	 The LGUs of Consolacion, Lapu-Lapu City, Minglanilla, City of Talisay, and Tudela in Cebu conducted pre-emptive evacuation in areas that are highly or very highly susceptible to hazards as identified in hazard maps and in localities that experienced considerable amounts of rainfall for the past several days. A total of 22 evacuation centers have been opened to cater the pre-emptively evacuated families from the mentioned LGUs. DSWD FO VII C/MATs continuously provide assistance to their respective LGUs in the management of evacuation centers.

c. Other Activities

DSWD DRMG

DOVID DIXING	
DATE	SITUATIONS / ACTIONS UNDERTAKEN
28 May 2023	 The Disaster Response Management Bureau (DRMB) Duty team attended the scheduled virtual Pre-Disaster Risk Assessment (PDRA) Analyst meeting relative to Super Typhoon (STY) "Mawar". The DRMB duty team provided updates to the National Child Protection Working Group (NCPWG) on the preparedness for response actions taken relative to TY Betty (Mawar) The DRMB duty staff coordinated with PAGASA and to all Field offices in preparation for the scheduled coordination meeting tomorrow, 29 May 2023.
26 May 2023	 The Disaster Response Management Bureau (DRMB) attended the Pre-Disaster Risk Assessment (PDRA) Analyst meeting relative to Super Typhoon (STY) "Mawar". The Disaster Response Management Bureau (DRMB) closely coordinates with the DSWD FOs for disaster preparedness measures and activities. DRMB closely coordinates with DOST-PAGASA for significant weather updates and other related information relative to STY "Mawar". All DRMB Quick Response Team (QRT) members and emergency equipment are on standby and ready for deployment. NRLMB ensures the replenishment and availability of FNIs for resource augmentation to DSWD FOs as need arises. NRLMB continuously repacks goods for possible augmentation.
25 May 2023	 Undersecretary for Disaster Response Management Group (DRMG) Dr. Diana Rose Cajipe, together with Special Assistant to the Secretary (SAS) for Disaster Response Management Ma. Isabel Lanada, SAS for Supply Chain Management and Logistics Marlon A. Alagao, and DSWD FOs, led and





DATE	SITUATIONS / ACTIONS UNDERTAKEN
	convened the meeting on DSWD Disaster Preparedness for Response on the
	Possible Effects of STY "Mawar".

DSWD FO NCR

DOMB TO HOK	T
DATE	SITUATIONS / ACTIONS UNDERTAKEN
28 May 2023	QRT members and the DRMD Operations Team reported on duty to constantly monitor weather updates and coordinate with concerned offices for significant disaster updates.
25 May 2023	 DSWD FO NCR through its Disaster Response Management Division (DRMD) attended and presented its preparedness measures for STY "Betty" during the Pre-Disaster Risk Assessment (PDRA) meeting organized by the Manila Disaster Risk Reduction and Management Council (MMDRRMC). DSWD FO NCR established its operations center and conducts daily monitoring of the weather situation. DSWD FO NCR closely coordinates with the LGUs through their respective Local Social Welfare and Development Offices (LSWDOs) and with Metro Manila Disaster Risk Reduction and Management Council (MMDRRMC) for reports on incidents requiring augmentation assistance. Members of the DSWD FO NCR QRT and the Motorcycle Riders Group are activated and on standby to respond to any eventualities. Volunteers who are assigned at DSWD FO NCR warehouse in Pasay City have been notified for duty to augment in the repacking of relief goods.

DSWD FO CAR

DATE	SITUATIONS / ACTIONS UNDERTAKEN
DATE 25 May 2023	 SITUATIONS / ACTIONS UNDERTAKEN DSWD FO CAR maintains daily monitoring of weather updates and other related information within the area of responsibility (AOR). DSWD FO CAR ensures availability of FNIs at the Regional and satellite warehouses. DSWD FO CAR conducted strategic prepositioning of relief goods in disaster-prone areas within the Region for immediate response. DSWD FO CAR closely coordinates with the LGUs for additional prepositioning of FNIs to their designated hubs. DSWD FO CAR coordinates with volunteers and service providers for the hauling of scheduled deliveries of FNIs. DSWD FO CAR QRTs are on standby and ready for deployment. DSWD FO CAR ensures availability of transportation and communication
	 DSWD FO CAR ensures availability of transportation and communication services ready for possible deployment if needed. DSWD FO CAR closely coordinates with the Emergency Telecommunications (ETC) Team for the testing of communication equipment.

DSWD FO I

DATE	SITUATIONS / ACTIONS UNDERTAKEN
28 May 2023	DSWD FO I facilitated the Regional Disaster Risk Reduction and Management
	Council 1 (RDRRMC 1) Response Cluster meeting to provide updates and
	status in connection with the possible effects of STY "Betty".
26 May 2023	DSWD FO I Incident Management Team (IMT) in Ilocos Norte and Ilocos Sur
	were activated while the IMT members in La Union and Pangasinan remained
	on standby for possible conduct of disaster response operations.
25 May 2023	DSWD FO I closely monitors the track and movement of STY "Mawar" through
	DOST-PAGASA and the Regional Disaster Risk Reduction and Management
	Council (RDRRMC) 1.
	DSWD FO I closely coordinates with the Provincial Disaster Risk Reduction and
	Management Councils (PDRRMCs) and the Provincial Social Welfare and





DATE	SITUATIONS / ACTIONS UNDERTAKEN
	 Development Offices (PSWDOs) to monitor the possible effects of the current weather condition and to ensure submission of reports when needed. DSWD FO I staff in different Provincial Operations Offices (POOs) are closely monitoring their respective (AORs) for any eventualities. DSWD FO I ensures the availability of all resources for possible augmentation to affected LGUs. Members of the IMT were on standby for possible activation of the DSWD FO I IMT while other DSWD staff were on standby for possible conduct of disaster response operations.

DSWD FO II

DATE	
DATE	SITUATIONS / ACTIONS UNDERTAKEN
28 May 2023	 DSWD FO II lead by Regional Director Lucia Suyu-Alan presented the FOs preparedness response measures relative to STY "Betty" on a media briefing with the Philippine Information Agency, PAGASA, OCD, and DILG. DSWD FO II constantly monitors weather updates and coordinates the necessary information through its SWADTs and P/C/MATs to concerned LGUs and offices specifically those areas under Tropical Cyclone Wind Signal No.1 as well as the areas that are susceptible to flooding and landslide in the region.
26 May 2023	 DSWD FO II Regional Director Lucia S. Alan presided the Response Cluster Meeting attended by Regional Directors and representatives of Cagayan Valley Regional Disaster Risk Reduction and Management Council (CVRDRRMC) member agencies. DSWD FO II issued a special order activating the Regional QRT, Provincial/City/Municipal Action Teams (P/C/MATs), Social Welfare and Development (SWAD) Offices, and Residential Care Facilities. The Regional QRT, SWAD Teams, and P/C/MATs in the Region continuously coordinate with the Local Disaster Risk Reduction and Management Offices (LDRRMOs) and LSWDOs for any concern that needs to be addressed by the FO. DSWD FO II ensures availability of FNIs at any given time.

DSWD FO III

DATE	CITUATIONS / ACTIONS INDERTAVEN
DATE	SITUATIONS / ACTIONS UNDERTAKEN
28 May 2023	 DSWD FO III lead by Regional Director Jonathan Dirain regularly monitors the Agency Operation Center and conduct operational briefing with the Rapid Deployment Team (RDT) to ensure that preparedness measures are in placed relative to the effects of STY "Betty". DSWD FO VI ensures the availability of FFPs and prepositions additional FFPs to the municipality of Subic and Castillejos, Zambales.
26 May 2023	 DSWD FO III continuously monitors the status of the prevailing weather system in coordination with Philippine warning agency. All SWAD Offices of DSWD FO III are enjoined to observe precautionary measures and monitor the possible effects of the weather system in their respective AORs.
25 May 2023	 DSWD FO III QRTs are ready for deployment once alert level status of the RDRRMC 3 is raised to Blue/Red. The QRT members were provided with refresher course on their roles and responsibilities during disaster response operations. Most of the team leaders were trained on CCCM. Other members were trained on Mental Health and Psychosocial Support, and Basic First Aid. The Rapid Deployment Team is on standby for continuous monitoring of STY "Mawar".





DSWD FO CALABARZON

DATE	SITUATIONS / ACTIONS UNDERTAKEN
24 May 2023	 DSWD FO CALABARZON Emergency Operations Center (EOC) and the QRTs are on alert status to monitor the possible effects of STY "Mawar". DSWD FO CALABARZON issued advisory on the possible activation of the Regional and Provincial QRTs and monitor the possible effects of the STY "Mawar" in the Region. DSWD FO CALABARZON EOC continuously conducts weather monitoring through DOST-PAGASA. DSWD FO CALABARZON closely coordinates with the RDRRMC IV-A Operations Center and PSWDOs for any significant updates relative to STY "Mawar". DSWD FO CALABARZON continuously coordinates with the RDRRMC IV-A disaster response agencies to ensure resources are available. DSWD FO CALABARZON is ready to support and facilitate assistance once requested by the RDRRMC IV-A and LGUs.

DSWD FO MIMAROPA

DATE	
DATE	SITUATIONS / ACTIONS UNDERTAKEN
27 May 2023	 DSWD FO MIMAROPA monitors daily local weather conditions and related eventualities through bulletins, warnings, and advisories issued by DOST- PAGASA, DENR-MGB, and other surveillance agencies.
26 May 2022	
26 May 2023	DSWD FO MIMAROPA deployed staff to the Province of Palawan to assist in the management of disaster response operations for the impending disaster.
22 May 2023	 DSWD FO MIMAROPA alerted the SWAD Team Offices to monitor daily local weather conditions and related eventualities, and ensure the provision of information to all concerned offices, divisions, sections, and units. DSWD FO MIMAROPA's expanded Regional/Provincial/City/Municipal (R/P/C/M) QRTs are on-call status together with special projects staff on a 24/7 basis for possible activation of the Operations Center to respond in case any untoward incident and eventualities are reported. DSWD FO MIMAROPA's logistical equipment and workforce are on standby. DSWD FO MIMAROPA maintains coordination with SWAD Team Offices and concerned LGUs for the management of stranded passengers in ports and terminals, if any. DSWD FO MIMAROPA's Information and Communications Technology Management Section (ICTMS) is on standby to ensure availability of a robust communication system. DSWD FO MIMAROPA closely coordinates with OCD and RDRRMC MIMAROPA to monitor the areas that may be affected by the weather disturbance, establish response mechanisms, and gather other related updates. DSWD FO MIMMAROPA ensures adherence to the NDRRMC's guidelines on COVID-19 Preparedness Measures. DSWD FO MIMAROPA ensures the availability of FNIs, transportation vehicles, and communications equipment.

DSWD FO V

DATE	SITUATIONS / ACTIONS UNDERTAKEN
24 May 2023	 DSWD FO V maintains daily monitoring of weather updates and other pertinent information. DSWD FO V alerted and instructed its P/MATs to coordinate with LSWDOs and LDRRMOs for weather updates and reports. The Regional Resource Operations Section (RROS) of DSWD FO V ensured the availability of FNIs for resource augmentation as need arises. DSWD FO V replenished relief goods to satellite office and LGU warehouses. DSWD FO V continuously repacks FFPs in its warehouses.





DSWD FO VI

DATE	SITUATIONS / ACTIONS UNDERTAKEN
27 May 2023	DSWD FO VI activated its Operations Center to continuously monitor weather updates from DOST-PAGASA and attended series of PDRA meetings spearheaded by OCD.
22 May 2023	 DSWD FO VI continuously monitors weather updates and coordinates with its R/P/C/M QRTs. DSWD FO VI instructed its QRTs to continuously monitor their respective AORs and immediately report disaster-related incidents/updates. DSWD FO VI continuously repacks FFPs in its Regional warehouse. DSWD FO VI continuously prepositions FNIs to strategic locations in the Region. DSWD FO VI constantly coordinates with LGUs for any disaster response update and requests for relief augmentation. DSWD FO VI ensures the availability of FNIs and transportation vehicles.

DSWD FO VII

DATE	SITUATIONS / ACTIONS UNDERTAKEN
28 May 2023	 DSWD FO VII SWAD Offices are alerted to closely coordinate with their local counterparts and their respective LDRRMCs and to monitor their respective AORs and provide significant updates to DSWD FO VII through the Disaster Response Information Management Section (DRIMS) of the Disaster Response Management Division (DRMD). DSWD FO VII through its DRMD-DRIMS constantly monitors weather updates and coordinates the necessary information to P/C/MATs and other concerned offices. DSWD FO VII continuously facilitate the repacking of FNIs in its warehouses in the three island provinces within the region. The DRMD of DSWD FO VII is in constant coordination with the OCD-7 and other concerned offices for significant disaster updates and for any response mobilization activities/stratetegies.
26 May 2023	 The QRT members of DSWD FO VII are on standby and ready to be deployed to areas that may be affected by the impending disaster to assist in delivering relief services to affected families and individuals. DSWD FO VII formulated a Preparedness Plan that outlines the necessary measures and activities to mitigate the effects of the impending disaster. DSWD FO VII ensures the availability of FNIs at any given time.

DSWD FO VIII

DOVAD I O VIII	
DATE	SITUATIONS / ACTIONS UNDERTAKEN
25 May 2023	 DSWD FO VIII maintains daily monitoring of the possible effect of the weather disturbance. DSWD FO VIII ensures availability of FNIs and functional evacuation centers. DSWD FO VIII closely coordinates with OCD and Tingog Party-List for possible provision of trucking services and/or service trucks. DSWD FO VIII continuously coordinates with the Disaster Response Management Division (DRMD) staff and SWAD Teams regarding updates on the weather status in the different provinces of the Region. DSWD FO VIII Sub-Field Offices (SFOs) and QRTs were alerted to be on standby for possible deployment.
	DSWD FO VIII attended the Preparedness Response Meeting with the DSWD Secretary in preparation for the possible effects of STY "Mawar".

DSWD FO IX

DATE	SITUATIONS / ACTIONS UNDERTAKEN
24 May 2023	DSWD FO IX, through its DRMD, continuously monitors daily weather updates.





DATE	SITUATIONS / ACTIONS UNDERTAKEN
	 DSWD FO IX ensures coordination with the Response Cluster member agencies for logistics support to immediately respond to any reported incident. DSWD FO IX closely coordinates with the LDRRMOs for significant updates relative to STY "Mawar". All C/MATs and QRT members of DSWD FO IX are on standby for any possible deployment to any imminent disaster and were instructed to immediately validate and assess reported incidents for any possible relief augmentation support needed. DSWD FO IX through its DRMD disseminated all monitored weather updates to its QRT members and directed them to gather other relevant updates from LGUs. DSWD FO IX continuously repacks relief goods at the DSWD Mampang warehouse in Zamboanga City and procures raw materials for the continuous production of FNIs.

DSWD FO Caraga

DATE	SITUATIONS / ACTIONS UNDERTAKEN
25 May 2023	 DSWD FO Caraga advised its SWAD Team Leaders to monitor their respective AORs and constantly coordinate with the LGUs and provide updates on the possible effects of STY "Mawar". DSWD FO Caraga and its Provincial QRTs are on standby for possible deployment including its Emergency Telecommunications equipment as needed. DSWD FO Caraga conducted prepositioning and replenishment of FNIs in warehouses of partner LGUs.

Photo Documentation








DSWD Field Office NCR through its Disaster Response Management Division (DRMD) headed by Mr. Bienvenido Barbosa, is continuously monitoring and preparing for the possible effects of Super Typhoon "Betty" (Mawar).



28 MAY 2023

DSWD Field Office I headed by Regional Director Marie Angela S. Gopalan, continuously monitors and prepares for the possible effects of Super Typhoon "Betty" (Mawar).

Source: https://www.facebook.com/dswdfo1









DSWD Field Office III headed by Regional Director Jonathan V. Dirain, continuously monitors and prepares for the possible effects of Super Typhoon "Betty" (Mawar).

Source: https://www.facebook.com/dswdfo3







DSWD Field Office VII through its Disaster Response Management Division (DRMD), monitors the situation of the families pre-emptively evacuated in preparation for the possible effects of Super Typhoon "Betty" (Mawar) in Cebu City.



27 MAY 2023

DSWD Field Office VII through its Disaster Response Management Division (DRMD), continuously repacks family food packs at the regional warehouse in preparation for the possible effects of Super Typhoon "Betty" (Mawar) in the region.















DSWD Field Office I with the assistance of volunteers and Philippine Army, continuously prepositions food and non-food items at DSWD Field Office I Vigan City, Ilocos Sur Satellite Warehouse and San Fernando, La Union Regional Warehouse in preparation for the possible effects of Super Typhoon "Betty" (Mawar) in the region.

Source: https://www.facebook.com/dswdfo1



21-27 MAY 2023

DSWD Field Office II through its Disaster Response Management Division (DRMD), conducts a crash course on DROMIC Reporting, Camp Coordination and Camp Management (CCCM) and Internally Displaced Persons (IDPs) Protection Training, and Warehouse Management in preparation for the possible effects of Super Typhoon "Betty" (Mawar).

Source: https://www.facebook.com/DSWDDos









This report is a continuation of the DSWD DROMIC Preparedness for Response Report #3 on the Super Typhoon (STY) "Mawar". The Disaster Response Operations Monitoring and Information Center (DROMIC) of the DSWD-DRMB is closely monitoring the possible effects of STY "Betty" and coordinating with the DSWD FOs for any significant updates.

Prepared by: Released by:

AARON JOHN B. PASCUA RODEL V. CABADDU