





DSWD DROMIC Report #11 on Super Typhoon "Julian"

as of 04 October 2024, 6PM

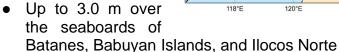
I. Situation Overview

Issued on 04 October 2024 at 11AM, "Julian" weakens into a Low Pressure Area (LPA) and is now outside the Philippine Area of Responsibility (PAR).

HAZARD AFFECTING COASTAL WATERS

24-Hour Sea Condition Outlook

Moderate or rough seas over the following coastal waters:



- Up to 2.5 m over the remaining seaboards of Ilocos Region and the seaboard of Zambales
- Up to 2.0 m over the northern seaboard of mainland Cagayan, the seaboard of Bataan, the western seaboard of Lubang Island, the western seaboard of Calamian Islands, the western seaboard of northern mainland Palawan, and the seaboard of Kalayaan Islands

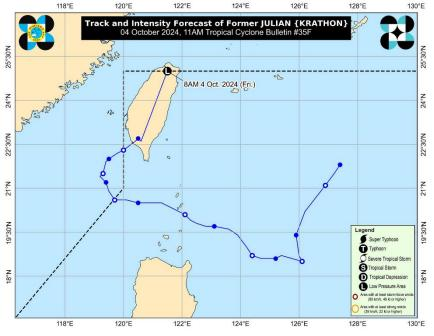
Mariners of small seacrafts, including all types of motorbancas, are advised not to venture out to sea under these conditions, especially if inexperienced or operating illequipped vessels



• "Julian" weakened into a remnant low at 8:00 AM today. The remnant circulation of "Julian" is forecast to merge with the frontal system over Taiwan area.

The Low Pressure Area was estimated based on all available data at 480 km North of Itbayat, Batanes (OUTSIDE PAR) (25.1 °N, 121.6 °E) and is moving Northward at 45km/h.

Source: DOST-PAGASA Tropical Cyclone Bulletin #35F



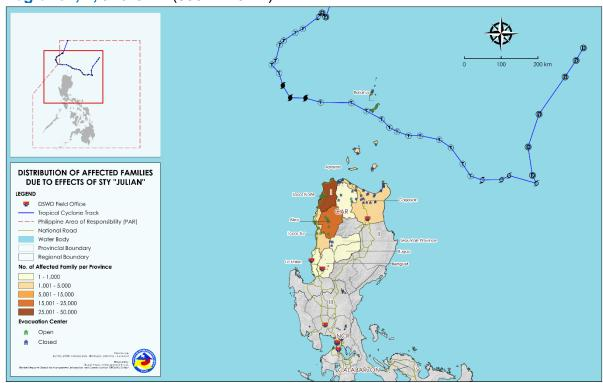






II. Status of Affected Areas and Population

A total of **79,063 families** or **277,669 persons** are affected in **868 barangays** in **Regions I, II,** and **CAR** (see Annex A).



III. Status of Displaced Population

a. Inside Evacuation Center

There are 21 families or 72 persons currently taking temporary shelter in six (6) evacuation centers in Regions II and CAR (see Annex B).

b. Outside Evacuation Center

There are **113 families** or **459 persons** temporarily staying with their relatives or friends (see Annex E).

c. Total Displaced Population

There are 134 families or 531 persons displaced in Regions II and CAR (see Annex F).

IV. Damaged Houses

A total of 2,301 houses were damaged; of which, 128 are totally damaged and 2,173 are partially damaged in Regions I, II, and CAR (see Annex G).







V. Cost of Humanitarian Assistance Provided

A total of ₱37,225,231.68 worth of assistance was provided to the affected families; of which, ₱21,859,213.81 from DSWD, ₱12,363,344.60 from the Local Government Units (LGUs), ₱2,960,933.27 from Non-Governmental Organizations (NGOs), and ₱41,740.00 from other Partners (see Annex H).

VI. Response Actions and Interventions

a. Standby Funds and Prepositioned Relief Stockpile

	•	STOCKPILE			TOTAL STANDBY
OFFICE	STANDBY	FAMILY	FOOD PACKS	OTHER FOOD	FUNDS &
OTTICE	FUNDS	QUANTITY	TOTAL COST	AND NON-FOOD ITEMS (FNIs)	STOCKPILE
TOTAL	171,007,315.96	1,913,199	1,450,836,856.67	1,185,918,136.63	2,807,762,309.26
DSWD CO	123,407,132.56	-	•	•	123,407,132.56
NRLMB NROC	-	188,879	115,730,869.16	195,121,018.07	310,851,887.23
NRLMB VDRC	-	183,665	102,028,672.08	29,414,785.15	131,443,457.23
DSWD FO I	3,000,000.00	62,179	45,790,148.25	43,430,911.50	92,221,059.75
DSWD FO II	3,000,000.00	107,474	117,224,991.72	95,796,004.70	216,020,996.42
DSWD FO CAR	3,000,000.00	63,960	49,669,702.17	55,765,342.29	108,435,044.46
OTHER FOs	38,600,183.40	1,307,042	1,020,392,473.29	766,390,074.92	1,825,382,731.61

Note: The Inventory Summary is as of 04 October 2024, 4PM.

Source: DSWD-DRMB and DSWD-NRLMB

1. Standby Funds

- ₱123.41 million Quick Response Fund (QRF) at the DSWD Central Office.
- ₱9 million available at DSWD FOs I, II, and CAR.
- ₱38.60 million available in other DSWD FOs which may support the relief needs of the families affected by Super Typhoon "Julian".

2. Prepositioned FFPs and Other Relief Items

- 372,544 FFPs available in Disaster Response Centers; of which, 188,879 FFPs are at the National Resource Operations Center (NROC), Pasay City and 183,665 FFPs are at the Visayas Disaster Resource Center (VDRC), Mandaue City.
- 233,613 FFPs available at DSWD FOs I, II, and CAR.
- 1,307,042 FFPs in other DSWD FOs which may support the relief needs of the families affected by Super Typhoon "Julian".
- ₱1.19 billion worth of other FNIs at NROC, VDRC, and all DSWD FOs warehouses.

b. Food and Non-food Items (FNIs)

DSWD FO I

DATE	ACTIVITIES
04 October 2024	 DSWD FO I augmented FFPs intended for distribution to the affected families in the following municipalities: First District of Ilocos Norte Nueva Era, Ilocos Norte DSWD FO I facilitated the distribution of additional FNIs to the affected families in the Province of Ilocos Sur.







DATE	ACTIVITIES
03 October 2024	 DSWD FO I augmented FFPs intended for distribution to the affected families in the following municipalities: Vintar, Ilocos Norte Laoag City, Ilocos Norte DSWD FO I facilitated the distribution of additional FNIs to the affected families in the following areas: (FFPs and Hygiene Kits) Provincial Government of Ilocos Norte (FFPs and Hygiene Kits) Provincial Government of Ilocos Sur (FFPs) Adams, Ilocos Norte (FFPs) Dingras, Ilocos Norte (FFPs) Batac City, Ilocos Norte
	(FFPs) Piddig, Ilocos Norte
02 October 2024	 DSWD FO I augmented FNIs intended for distribution to the affected families in the following municipalities: (FFPs) Provincial Government of Ilocos Norte (FFPs) Second District of Ilocos Norte (FFPs) Dingras, Ilocos Norte (FFPs, Bottled Water, and other NFIs) Batac City through the Provincial Government of Ilocos Norte DSWD FO I facilitated the distribution of FFPs to the affected families in the following municipalities: Batac City, Ilocos Norte Piddig, Ilocos Norte Dingras, Ilocos Norte
01 October 2024	 DSWD FO I augmented FFPs intended for distribution to the affected families in the following municipalities: Batac City, Ilocos Norte Piddig, Ilocos Norte Provincial Government of Ilocos Norte DSWD FO I facilitated the distribution of FFPs to the affected families in the following municipalities: Batac City, Ilocos Norte Piddig, Ilocos Norte Dingras, Ilocos Norte
30 September 2024	 DSWD FO I distributed FFPs to families affected by Typhoon "Julian" in the province of Ilocos Norte and Dingras, Ilocos Norte. DSWD FO I assessed the request of Province of Ilocos Norte, Dingras, Adams and Batac City, Ilocos Norte for relief augmentation.

DSWD FO II

DATE	ACTIVITIES
04 October 2024	DSWD FO II continuously facilitated the provision of FFPs to the
	families and persons affected by the Super Typhoon "Julian".
02 October 2024	DSWD FO II distributed FFPs to families and persons affected
	by Super Typhoon "Julian" in the municipality of Basco, Batanes.
01 October 2024	DSWD FO II through its Social Welfare and Development
	(SWAD) Team Batanes distributed FFPs to the affected families
	in the municipality of Basco.
30 September 2024	DSWD FO II distributed FNIs to the families affected by Typhoon
	"Julian" in the municipalities of Santa Ana, Santa Praxedes,
	Pamplona, Appari and Santa Teresita, Cagayan.







DSWD FO CAR

DATE	ACTIVITIES
04 October 2024	 DSWD FO CAR augmented FFPs intended for distribution to the affected families in the following municipalities: (FFPs) Lagayan, Abra (FFPs) San Quintin, Abra
03 October 2024	 DSWD FO CAR augmented FNIs intended for distribution to the affected families in the following municipalities: (FFPs and Hygiene Kits) Kiangan, Ifugao (FFPs) Sta. Marcela, Apayao (FFPs, Hygiene Kits, and Kitchen Kits) Conner, Apayao (FFPs, Hygiene Kits, and Sleeping Kits) Bucay, Abra (FFPs) Bangued, Abra (FFPs) Lacub, Abra DSWD FO CAR distributed FFPs to the affected families in Kiangan, Ifugao.
02 October 2024	 DSWD FO CAR distributed FFPs to the affected families in Sta. Marcela, Apayao. DSWD FO CAR augmented FFPs intended for distribution to the affected families in Bangued, Abra. DSWD FO CAR augmented FNIs intended for distribution to the affected families in Danglas and Dolores in Abra.
01 October 2024	 DSWD FO CAR distributed FNIs to the families affected by Super Typhoon "Julian" in Tuplac, Kiangan. DSWD FO CAR augmented FFPs intended for distribution to the affected families in Tadian, Mountain Province.
30 September 2024	DSWD FO CAR distributed FNIs to the families affected by Typhoon "Julian" in Lagangilang, Abra and Baguio City.

c. Internally Displaced Person (IDP) Protection

DSWD FO II

DATE	ACTIVITIES
04 October 2024	 DSWD FO II through its personnel in the province of Batanes, continuously provided psychosocial interventions to the IDPs staying inside the evacuation centers.
02 October 2024	 DSWD FO II through its personnel in the province of Batanes, provided psychosocial interventions to the IDPs staying inside the evacuation centers.
30 September 2024	 DSWD FO II through its Social Welfare and Development Team (SWADT) Cagayan conducted Psychosocial First Aid (PFA) support to the IDPs in Sta. Ana, Cagayan.

d. Camp Coordination and Camp Management (CCCM)

DSWD FO I

DATE	ACTIVITIES
04 October 2024	 DSWD FO I maintains close coordination with the affected LGUs in monitoring the status of the displaced families and persons inside the evacuation centers and continuously provides technical assistance on CCCM and IDP protection.

DSWD FO II

DATE	ACTIVITIES
04 October 2024	DSWD FO II maintained close coordination with the affected LGUs in monitoring the status of the displaced families and







DATE	ACTIVITIES
	persons inside the evacuation centers and continuously provides technical assistance on CCCM and IDP protection.
02 October 2024	DSWD FO II conducted inspection of the evacuation centers in the municipalities of Santa Praxedes and Claveria in Cagayan.

DSWD FO CAR

DOILD 1 O O/ 111	
DATE	ACTIVITIES
04 October 2024	DSWD FO CAR maintains close coordination with the affected LGUs in monitoring the status of the displaced families and persons inside the evacuation centers and continuously provides technical assistance on CCCM and IDP protection.

e. Other Activities

DSWD DRMG	
DATE	ACTIVITIES
04 October 2024	 President Ferdinand Marcos Jr. together with the DSWD Secretary Rex Gatchalian and DRMG Undersecretary Dianna Rose S. Cajipe, MD FPOGS, led the distribution of FNIs and financial assistance to the families and persons affected by Super Typhoon "Julian" in Batanes. The Disaster Response Management Bureau (DRMB) closely coordinates and collaborates with DSWD FOs and other relevant Offices/Bureaus/Sections/Units (OBSU) to monitor and oversee the release of FFPs to the affected LGUs intended for distribution to the families affected by Super Typhoon "Julian". DRMB closely coordinates with the DSWD Field Offices (FOs) for significant disaster response updates relative to Super Typhoon "Julian". DRMB closely coordinates with DOST-PAGASA for significant weather updates and other related information relative to Super Typhoon "Julian". DRMB through the DSWD Disaster Response Command Center (DRCC) closely coordinates with the National Disaster Risk Reduction and Management Operations Center (NDRRMOC) and other concerned offices for significant updates and other related information about Super Typhoon "Julian". The National Resource and Logistics Management Bureau (NRLMB) ensures the replenishment and availability of FNIs for resource augmentation to DSWD FOs as need arises.
03 October 2024	 The Disaster Response Management Group (DRMG) led by DRMG Undersecretary Dianna Rose S. Cajipe, MD FPOGS, conducted a site visit in Batanes to monitor the situation and assess the needs of the families affected by Super Typhoon "Julian".
28 September 2024	 DRMB officials and concerned personnel attended the Pre- Disaster Risk Assessment (PDRA) Core Group Meeting to evaluate the level of risk of Typhoon "Julian" by assessing the area's exposure and vulnerability, and ensuring preparedness measures are tailored for effective response operations.
27 September 2024	 DRMG Undersecretary Dianna Rose S. Cajipe attended the Pre-Disaster Risk Assessment (PDRA) Core Group Meeting relative to Typhoon "Julian". DRMB coordinated with DSWD FOs for their disaster preparedness measures and activities.







DSWD FO I

DATE	ACTIVITIES
03 October 2024	 DSWD FO I closely coordinated with the affected LGUs and other concerned offices for significant updates and further requests for augmentation. DSWD FO I maintained close monitoring of weather updates and other pertinent information through all available sources. DSWD FO I continuously provided disaster updates through the Advanced Data Gathering for Assistance Preparedness for Protection (AGAPP) mobile application. DSWD FO I ensured the availability of FNIs.
30 September 2024	 DSWD FO I attended the Regional Disaster Risk Reduction and Management Council (RDRRMC) Meeting. DSWD FO I through its Disaster Response Management Division (DRMD) activated the Regional Emergency Operations Center (EOC).
27 September 2024	DSWD FO I attended the Regional Disaster Risk Reduction and Management Council (RDRRMC) PDRA Meeting.

DSWD FO II

DATE	ACTIVITIES
04 October 2024	 DSWD FO II provided financial assistance to the families and persons affected by Super Typhoon "Julian". DSWD FO II through its Disaster Response Management Division (DRMD), Social Welfare and Development (SWAD) Teams, and City / Municipal Action Teams (C/MATs) maintains close coordination with the Provincial / City / Municipal Social Welfare and Development Offices (P/C/MSWDOs) and Provincial / City / Municipal Disaster Risk Reduction Management Offices (P/C/MDRRMOs) in the provinces of Batanes, Cagayan, Isabela, Quirino and Nueva Vizcaya for significant updates. DSWD FO II maintains close coordination with the Office of Civil Defense (OCD) II and other Regional Disaster Risk Reduction and Management Council (RDRRMC) member agencies. DSWD FO II continuously provided disaster updates through the Assistance Preparedness for Protection (AGAPP) mobile application. DSWD FO II through its personnel in the province of Batanes continuously conducted needs analysis in the affected areas. DSWD FO II continuously disseminated Information, Education and Communication (IEC) materials relative to the disaster response operations of the department.
	 DSWD FO II ensured the availability of FNIs.
	 DSWD FO II continuously provided technical assistance on DROMIC Reporting to the P/C/MSWDOs, and P/C/MDRRMOs.
02 October 2024	 DSWD FO II led by DRMD Officer-in-Charge Mylene Attaban attended a meeting facilitated by OCD II regarding the conduct of Rapid Damage Assessment and Needs Analysis (RDANA) in the province of Batanes. DSWD FO II attended the Regional Response Cluster Meeting.

DSWD FO CAR

DATE	ACTIVITIES
03 October 2024	DSWD FO CAR through its DRMD, Regional QRTs, and SWAD Teams actively monitored the weather updates and relevant information from all available sources.







DATE	ACTIVITIES
	 DSWD FO CAR closely coordinated with the affected LGUs and other concerned offices for significant updates and further requests for augmentation. DSWD FO CAR ensured the availability of (FNIs), transportation, and communication equipment. DSWD FO CAR continuously provided disaster updates through the Assistance Preparedness for Protection (AGAPP) mobile application. DSWD FO CAR facilitated the unloading of the delivered FFPs from the National Resource Operations Center (NROC) intended for prepositioning at the satellite warehouse in Abra.
01 October 2024	 DSWD FO CAR continuously conducted quality checking of FNFIs across its regional satellite warehouses.
27 September 2024	 DSWD FO CAR attended the Pre-Disaster Risk Assessment (PDRA) meeting together with other Regional Disaster Risk Reduction and Management Council (RDRRMC) member agencies. DSWD FO CAR's Regional Emergency Telecommunications Team (RETT) were on standby. DSWD FO CAR provided technical assistance on disaster reporting and management in Tineg, Abra.







Annexes

Annex A. Number of Affected Families / Persons

DECION / DROVINCE / MUNICIPALITY	NUME	BER OF AFFECT	ΓED
REGION / PROVINCE / MUNICIPALITY	Barangays	Families	Persons
GRAND TOTAL	868	79,063	277,669
REGION I	567	49,577	179,664
Ilocos Norte	427	46,644	168,691
Adams	1	920	2684
Bacarra	12	547	1674
Badoc	1	56	241
Bangui	13	545	1924
Banna (Espiritu)	13	279	1003
CITY OF BATAC	40	3140	9586
Burgos	10	217	894
Carasi	3	396	1706
Currimao	19	975	3610
Dingras	28	2549	7189
Dumalneg	4	924	3203
LAOAG CITY	74	13258	49235
Marcos	9	234	939
Nueva Era	4	502	1735
Pagudpud	12	172	664
Paoay	24	1608	5852
Pasuquin	27	3273	11410
Piddig	23	6739	22673
Pinili	11	60	214
San Nicolas	22	3683	13724
Sarrat	24	1341	5572
Solsona	19	872	3286
Vintar	34	4354	19673
Ilocos Sur	131	2,828	10,622
Banayoyo	8	55	185
Bantay	1	9	38
Burgos	7	53	158
Cabugao	8	27	93
CITY OF CANDON	23	555	2292
Cervantes	13	153	731
Galimuyod	13	2	6
Lidlidda	2	3	12
Narvacan	11	290	913
Quirino (Angkaki)	5	1251	4674
San Juan (Lapog)	6	1231	4074
Santa Santa	5	78	252
Santa Catalina	2	10	
Santa Catalina Santa Cruz	1	2	8
	1	1	<u> </u>
Santa Maria	17		
Santiago		184 5	704
Sigay	4	21	<u>15</u>
Sinait	4		75
Suyo	2	9	20
CITY OF VIGAN	10	109	362
La Union	9	105	351
Balaoan	2	4	18
Bangar	5	61	194
Luna	1	31	111







DECION / DROVINGE / MUNICIPALITY	NUME	BER OF AFFECT	ED
REGION / PROVINCE / MUNICIPALITY	Barangays	Families	Persons
CITY OF SAN FERNANDO	1	9	28
REGION II	130	10,356	32,899
Batanes	29	7,090	21,348
Basco	6	3,948	11,549
Itbayat	5	1,000	2,996
Ivana	4	466	1,564
Mahatao	4	650	1,777
Sabtang	6	573	1,929
Uyugan	4	<i>4</i> 53	1,533
Cagayan	101	3,266	11,551
Abulug	2	11	27
Allacapan	4	42	144
Aparri	8	64	202
Baggao	2	12	30
Ballesteros	10	238	929
Calayan	12	1,825	6,311
Camalaniugan	7	151	692
Claveria	7	88	346
Gattaran	5	63	169
Gonzaga	5	92	353
Lal-lo	9	220	751
Lasam	3	9	21
Pamplona	1	2	6
Piat '	1	6	21
Rizal	1	1	3
Santa Ana	7	53	159
Santa Praxedes	6	35	91
Santa Teresita	11	354	1,296
CAR	171	19,130	65,106
Abra	112	17,959	60,675
Bangued	16	1,618	8,009
Bucay	2	149	401
Daguioman	2	3	10
Danglas	3	36	107
Dolores	3	53	157
La Paz	1	200	453
Lacub	2	10	46
Lagangilang	2	94	292
Lagayan	5	1,746	4,886
Licuan-Baay (Licuan)	11	1,787	5,519
Pidigan	6	764	1,982
Sallapadan	9	2,393	7,380
San Juan	19	4,036	14,190
San Quintin	3	225	680
Tineg	10	1,555	4,992
Tubo	10	1,403	5,224
Villaviciosa	8	1,887	6,347
Apayao	21	882	3,433
Calanasan (Bayag)	4	534	2,085
Conner	2	2	2,003
Flora	1	1	3
Luna	2	6	26
Pudtol	2	54	166
Santa Marcela	10	285	1,146
Santa Marceia	10	200	1,140







REGION / PROVINCE / MUNICIPALITY	NUMBER OF AFFECTED				
REGION / PROVINCE / MUNICIPALITY	Barangays	Families	Persons		
Benguet	4	177	539		
Itogon	2	2	9		
Kapangan	2	175	530		
Baguio City	21	<i>7</i> 5	323		
Ifugao	1	2	7		
Kiangan	1	2	7		
Mountain Province	12	35	129		
Bontoc	2	3	16		
Bauko	3	3	10		
Besao	2	20	67		
Sabangan	1	1	3		
Sagada	1	2	4		
Tadian	3	6	29		

Source: DSWD FOs

Annex B. Number of Displaced Families / Persons Inside Evacuation Center

	NUMBER OF NUMBER OF DISPLACED					D	
REGION / PROVINCE /		EVACUATION		INSIDE ECs			
MUNICIPALITY	CENTER		Fam	Families		Persons	
	CUM	NOW	CUM	NOW	CUM	NOW	
GRAND TOTAL	137	6	2,052	21	7,135	72	
REGION I	64	-	1,329	-	4,955	-	
Ilocos Norte	45	-	1,150	-	4,377	-	
CITY OF BATAC	2	-	52	-	155	-	
Dumalneg	1	-	1	-	4	-	
LAOAG CITY	38	-	1091	-	4194	-	
Pagudpud	1	1	2	-	10	-	
Paoay	1	1	1	-	3	-	
Vintar	2	ı	3	1	11	-	
Ilocos Sur	16	ı	156	-	507	-	
Burgos	1	ı	4	1	6	-	
Cabugao	1	ı	1	1	4	-	
CITY OF CANDON	1	ı	11	1	41	-	
Narvacan	2	ı	4	1	9	-	
Santa	1	-	29	1	94	-	
CITY OF VIGAN	10	-	107	-	353	-	
La Union	3	-	23	-	71	-	
Bangar	2	-	14	1	43	-	
CITY OF SAN FERNANDO	1	-	9	1	28	-	
REGION II	51	5	483	20	1,503	68	
Batanes	8	5	123	20	402	68	
Basco	2	1	76	9	257	31	
Itbayat	2	1	26	1	<i>7</i> 5	11	
Ivana	1	1	12	6	38	13	
Mahatao	1	-	5	-	19	-	
Sabtang	2	2	4	4	13	13	
Cagayan	43	-	360	-	1,101	-	
Abulug	2	-	11	-	27	-	
Allacapan	1	-	2	-	5	-	
Aparri	2	-	18	-	49	-	
Calayan	8	-	97	-	296	-	
Camalaniugan	2	-	7	-	29	-	
Claveria	3	-	53	-	198	-	
Gattaran	7		57	-	147	-	







	NUMBER OF EVACUATION		NUMBER OF DISPLACED			
REGION / PROVINCE /					E ECs	
MUNICIPALITY		CENTERS (ECs) Families				
	CUM	NOW	CUM	NOW	CUM	NOW
Gonzaga	2	-	11	-	34	-
Lal-lo	2	ı	32	-	111	•
Pamplona	1	ı	2	-	6	•
Santa Ana	6	•	34		104	-
Santa Praxedes	5	-	29		72	-
Santa Teresita	2	-	7		23	-
CAR	22	1	240	1	677	4
Abra	10	-	147		390	-
Bucay	1	-	5		12	-
Danglas	1	-	13		41	-
Dolores	2	-	39		95	-
La Paz	1	-	58	-	151	-
Lagangilang	1	-	24	-	55	-
Lagayan	1	-	4	-	18	-
Sallapadan	1	-	2		15	-
Tubo	1	-	1		2	-
Villaviciosa	1	-	1	-	1	-
Apayao	7	-	76	-	236	-
Calanasan (Bayag)	2	-	17	-	55	-
Flora	1	-	1	-	3	-
Luna	1	-	4	-	12	-
Pudtol	3	-	54	-	166	-
Benguet	1	-	1	-	3	-
Itogon	1	•	1	-	3	-
Baguio City	1	1	1	1	4	4
Mountain Province	3	-	15	-	44	-
Besao	2	-	12	-	33	-
Tadian	1	-	3	-	11	-

Source: DSWD FOs

Annex C. Sex & Age Distribution of IDPs Inside Evacuation Center

Annex of ock a Age Distribution of IDI 3 mislae Evacuation center							
	SEX & AGE DISTRIBUTION of IDPS INSIDE ECS						
REGION / PROVINCE /	SCHOOL AG	E 6-12 y/o	ADULT 18-59 y/o				
MUNICIPALITY	Male	Female	Male	Female			
	NOW	NOW	NOW	NOW			
GRAND TOTAL	1	1	1	1			
CAR	1	1	1	1			
Baguio City	1	1	1	1			

Note: Annex C reflects the available sex and age-disaggregated data of the IDPs inside the evacuation centers (ECs). The DSWD FOs in coordination with the affected LGUs are continuously gathering the disaggregated data of the displaced population inside ECs. Ongoing assessment and validation.

Source: DSWD FO CAR

Annex D. Sectoral Distribution of IDPs inside ECs

/ IIIIO	
	PERSONS W/ DISABILITY
REGION / PROVINCE / MUNICIPALITY	Male
	NOW
GRAND TOTAL	1
CAR	1
Abra	1
Dolores	1

Note: Annex D reflects the available sectoral-disaggregated data of the IDPs inside the evacuation centers (ECs). The DSWD FOs in coordination with the affected LGUs are continuously gathering the sectoral data of the displaced population inside ECs. Ongoing assessment and validation.

Source: DSWD FO CAR







Annex E. Number of Displaced Families / Persons Outside Evacuation Center

Allies L. Nulliber of Displaced Families	NUMBER OF DISPLACED				
	NUMBER OF DISPLACED OUTSIDE ECs				
REGION / PROVINCE / MUNICIPALITY	Fam	ilies	Pers	one	
	CUM	NOW	CUM	NOW	
GRAND TOTAL	1,785	113	6,113	459	
REGION I	332	-	1,214	-	
Ilocos Norte	245	-	948	-	
LAOAG CITY	245	-	948	-	
Ilocos Sur	82	-	246	-	
Bantay	2	-	9	-	
Burgos	6	-	13	-	
Galimuyod	2	-	6	-	
Narvacan	24	-	58	-	
Santa Maria	1	-	2	-	
Santiago	35	-	128	-	
Sigay	3	-	7	-	
Suyo	7	-	14	-	
CITY OF VIGAN	2	-	9	-	
La Union	5	-	20	-	
Balaoan	2	-	10	-	
Bangar	3	-	10		
REGION II	876	28	2,905	74	
Batanes	172	28	532	74	
Basco	17	7	53	13	
Itbayat	88	-	257	-	
Ivana	33	3	112	7	
Mahatao	5	5	13	13	
Sabtang	13	13	41	41	
Uyugan	16	-	56	-	
Cagayan	704	-	2,373	-	
Allacapan	6	-	21	-	
Aparri	44	-	149	-	
Baggao	12	-	30	-	
Calayan	267	-	810	-	
Claveria	5	-	15	-	
Gattaran	6	-	22	-	
Gonzaga	4	-	13	-	
Lasam	1	-	4	-	
Santa Ana	19	-	55	-	
Santa Teresita	340	-	1,254	-	
CAR	577	85	1,994	385	
Abra	520	64	1,759	283	
Bangued	159	41	748	204	
Bucay	33	-	92	-	
Daguioman	3	-	10	- 10	
Danglas	23	5	66	12	
Dolores	142	-	12		
La Paz Lacub	6	6	302 32	32	
Lagangilang	68		227		
Lagangilang Licuan-Baay (Licuan)	2	2	8	- 8	
Sallapadan	1	-	1	0	
	72	10	239	27	
San Juan San Quintin	1	-	239		
Tineg	5	-	<u> </u>	-	
riney) 3	_	10		







	NUMBER OF DISPLACED					
REGION / PROVINCE / MUNICIPALITY	OUTSIDE ECs					
REGION / PROVINCE / WIGHICIPALITY	Fam	ilies	Persons			
	CUM	NOW	CUM	NOW		
Villaviciosa	1	•	4	-		
Apayao	28	•	97	-		
Calanasan (Bayag)	24	-	77	-		
Luna	2	•	14	-		
Santa Marcela	2	•	6	-		
Benguet	2	2	11	11		
Itogon	1	1	6	6		
Kapangan	1	1	5	5		
Baguio City	21	15	102	75		
Ifugao	1	•	2	-		
Kiangan	1	•	2	-		
Mountain Province	5	4	23	16		
Bontoc	1	1	8	8		
Sagada	2	2	4	4		
Tadian	2	1	11	4		

Source: DSWD FOs

Annex F. Total Number of Displaced Families / Persons

Alliox I I I I I I I I I I I I I I I I I I I	TOTAL DISPLACED					
REGION / PROVINCE / MUNICIPALITY	Families		Persons			
	CUM	NOW	CUM	NOW		
GRAND TOTAL	3,837	134	13,248	531		
REGION I	1,661		6,169	-		
Ilocos Norte	1,395	-	5,325	-		
CITY OF BATAC	52	-	155	-		
Dumalneg	1	-	4	-		
LAOAG CITY	1336	-	5142	-		
Pagudpud	2	-	10	-		
Paoay	1	-	3	-		
Vintar	3	-	11	-		
Ilocos Sur	238	•	753	-		
Bantay	2	-	9	-		
Burgos	10	-	19	-		
Cabugao	1	-	4	-		
CITY OF CANDON	11	-	41	-		
Galimuyod	2	-	6	-		
Narvacan	28	-	67	-		
Santa	29	-	94	-		
Santa Maria	1	-	2	-		
Santiago	35	-	128	-		
Sigay	3	-	7	-		
Suyo	7	1	14	-		
CITY OF VIGAN	109	1	362	-		
La Union	28	•	91	-		
Balaoan	2	1	10	-		
Bangar	17	1	53	-		
CITY OF SAN FERNANDO	9	1	28	-		
REGION II	1,359	48	4,408	142		
Batanes	295	48	934	142		
Basco	93	16	310	44		
Itbayat	114	1	332	11		
Ivana	45	9	150	20		







	TOTAL DISPLACED				
REGION / PROVINCE / MUNICIPALITY	Families Persons				
	CUM	NOW	CUM	NOW	
Mahatao	10	5	32	13	
Sabtang	17	17	54	54	
Uyugan	16	-	56	-	
Cagayan	1,064	-	3,474	-	
Abulug	11	-	27	-	
Allacapan	8	-	26	-	
Aparri	62	-	198	-	
Baggao	12	-	30	-	
Calayan	364 7	-	1,106	-	
Camalaniugan Claveria		-	29	-	
	58 63	-	213 169	-	
Gattaran	15	-	47	-	
Gonzaga Lal-lo	32	-	111	-	
Lasam		-	4		
Pamplona	2	-	6	-	
Santa Ana	53	-	159	-	
Santa Aria Santa Praxedes	29		72		
Santa Fraxeues Santa Teresita	347	-	1,277		
CAR	817	86	2,671	389	
Abra	667	64	2,149	283	
Bangued	159	41	748	204	
Bucay	38	-	104	-	
Daguioman	3	_	10	_	
Danglas	36	5	107	12	
Dolores	43	-	107	-	
La Paz	200	_	453	_	
Lacub	6	6	32	32	
Lagangilang	92	-	282	-	
Lagayan	4	-	18	_	
Licuan-Baay (Licuan)	2	2	8	8	
Sallapadan	3	_	16	-	
San Juan	72	10	239	27	
San Quintin	1	-	3	-	
Tineg	5	-	15	-	
Tubo	1	_	2	-	
Villaviciosa	2	-	5		
Apayao	104	-	333	-	
Calanasan (Bayag)	41	-	132	-	
Flora	1	-	3	-	
Luna	6	-	26	-	
Pudtol	54	1	166	1	
Santa Marcela	2	1	6	1	
Benguet	3	2	14	11	
Itogon	2	1	9	6	
Kapangan	1	1	5	5	
Baguio City	22	16	106	79	
Ifugao	1	-	2	-	
Kiangan	1	-	2		
Mountain Province	20	4	67	16	
Bontoc	1	1	8	8	
Besao	12	-	33	-	
Sagada	2	2	4	4	







	TOTAL DISPLACED			
REGION / PROVINCE / MUNICIPALITY	Families		Persons	
	CUM	NOW	CUM	NOW
Tadian	5	1	22	4

Source: DSWD FOs

Annex G. Number of Damaged Houses

Annex G. Number of Damaged Houses	NO OF DAMAGED HOUSES			
REGION / PROVINCE / MUNICIPALITY	Total	Totally	Partially	
GRAND TOTAL	2,301	128	2,173	
REGION I	219	1	218	
Ilocos Norte	133	1	132	
Badoc	56	-	56	
Bangui	1	-	1	
CITY OF BATAC	25	-	25	
Burgos	8	-	8	
Currimao	6	-	6	
LAOAG CITY	27	-	27	
Pasuquin	7	1	6	
Vintar	3	-	3	
Ilocos Sur	83	-	83	
Cervantes	5	-	5	
San Juan (Lapog)	1	-	1	
Santa Catalina	10	-	10	
Suyo	2	-	2	
CITY OF VIGAN	65	-	65	
La Union	3	-	3	
Balaoan	3	-	3	
REGION II	2,054	123	1,931	
Batanes	1,989	121	1,868	
Basco	949	72	877	
Itbayat	290	1	289	
Ivana	347	2	345	
Mahatao	51	7	44	
Sabtang	340	36	304	
Uyugan	12	3	9	
Cagayan	65	2	63	
Aparri	1	1	-	
Ballesteros	1	-	1	
Calayan	57	-	57	
Santa Praxedes	6	1	5	
CAR	28	4	24	
Abra	6	-	6	
Lacub	2	-	2	
Lagangilang	2	-	2	
Sallapadan	1	-	1	
San Juan	1	-	1	
Apayao	6	-	6	
Calanasan (Bayag)	3	-	3	
Conner	2	-	2	
Santa Marcela	1	-	1	
Benguet	1	1	-	
Itogon	1	1	-	
Baguio City	10	2	8	
Ifugao	2	-	2	
Kiangan	2	-	2	







REGION / PROVINCE / MUNICIPALITY	NO. OF DAMAGED HOUSES			
REGION / PROVINCE / MUNICIPALITY	Total	Totally	Partially	
Mountain Province	3	1	2	
Barlig	1	-	1	
Bauko	1	1	-	
Tadian	1	-	1	

Source: DSWD FOs

Annex H. Cost of Assistance Provided to Affected Families / Persons

REGION / PROVINCE /	sistance Provided to Affected Families / Persons COST OF ASSISTANCE				
MUNICIPALITY	DSWD	LGUs	NGOs	OTHERS	GRAND TOTAL
GRAND TOTAL	21,859,213.81	12,363,344.60	2,960,933.27	41,740.00	37,225,231.68
REGION I	15,637,548.05	9,037,023.45		- 1,1 -0.00	27,630,504.77
Ilocos Norte	13,214,411.85	8,772,078.00	1,133,347.52	-	23,119,837.37
PLGU	4,522,580.00	-	1,133,347.52	-	5,655,927.52
Adams	638,880.00	162,400.00	-	-	801,280.00
Bacarra	-	162,400.00	-	-	162,400.00
Badoc	-	19,600.00	-	-	19,600.00
Bangui	14,200.00	372,080.00	-	-	386,280.00
Banna (Espiritu)	-	105,340.00	-	-	105,340.00
CITY OF BATAC	1,124,952.00	791,816.00	-	-	1,916,768.00
Burgos	-	287,800.00	-	-	287,800.00
Currimao	-	322,064.00	-	-	322,064.00
Dingras	2,128,070.00	28,350.00	-	-	2,156,420.00
LAOAG CITY	447,630.00	1,900,630.00	-	-	2,348,260.00
Nueva Era	399,300.00	125,500.00	-	-	524,800.00
Pagudpud	284,000.00	34,104.00	-	-	318,104.00
Paoay	-	243,600.00	-	-	243,600.00
Pasuquin	284,000.00	-	-	-	284,000.00
Piddig	2,238,150.00	2,454,650.00	-	-	4,692,800.00
Pinili	-	39,000.00	-	-	39,000.00
San Nicolas	-	704,844.00	-	-	704,844.00
Sarrat	-	331,800.00	-	-	331,800.00
Solsona	-	686,100.00	-	-	686,100.00
Vintar	1,132,649.85	-	-	-	1,132,649.85
Ilocos Sur	2,423,136.20	175,401.24	1,232,007.81	-	3,830,545.25
PLGU	1,782,279.25	-	1,232,007.81	-	3,014,287.06
Banayoyo	32,080.15	-	-	-	32,080.15
Burgos	18,651.25	-	-	-	18,651.25
Cabugao	1,492.10	-	-	-	1,492.10
CITY OF CANDON	232,767.60	-	-	-	232,767.60
Galimuyod	1,492.10	450.00	-	-	1,942.10
Narvacan	121,606.15	-	-	-	121,606.15
Santa	21,635.45	-	-	-	21,635.45
Santa Catalina	5,968.40	37,624.00	-	-	43,592.40
Santa Maria	746.05	-	-	-	746.05
Santiago	126,082.45	-	-	-	126,082.45
Sinait	8,206.55	-	-	-	8,206.55
CITY OF VIGAN	70,128.70	137,327.24	-	-	207,455.94
La Union	-	89,544.21	590,577.94	-	680,122.15
PLGU	-	-	590,577.94	-	590,577.94
Balaoan	-	300.00	-	-	300.00
Bangar	-	65,279.75	-	-	65,279.75
Luna	-	10,850.00	-	-	10,850.00
CITY OF SAN	_	13,114.46	-	-	13,114.46
FERNANDO		, 10			- /







REGION / PROVINCE /		cos	T OF ASSISTA	NCE	
MUNICIPALITY	DSWD	LGUs	NGOs	OTHERS	GRAND TOTAL
REGION II	5,418,573.41	-	-	-	5,418,573.41
Batanes	4,855,032.04	-	-	-	4,855,032.04
Basco	3,082,230.20	-	-	-	3,082,230.20
Itbayat	711,790.00	-	-	-	711,790.00
Ivana	295,587.74	-	-	-	295,587.74
Mahatao	448,672.56	-	-	-	448,672.56
Uyugan	316,751.54	-	-	-	316,751.54
Cagayan	563,541.37	-	-	-	563,541.37
Abulug	8,895.04	-	-	-	8,895.04
Aparri	26,685.12	-	-	-	26,685.12
Ballesteros	243,400.64	-	-	-	243,400.64
Calayan	110,876.80	-	-	-	110,876.80
Camalaniugan	42,327.60	-	_	-	42,327.60
Gonzaga	64,902.32	-	_	-	64,902.32
Pamplona	1,410.92	-	_	-	1,410.92
Santa Ana	39,028.67	_	_	_	39,028.67
Santa Praxedes	13,273.50	_	_	_	13,273.50
Santa Teresita	12,740.76	_	_	_	12,740.76
CAR	803,092.35	3,326,321.15	5,000.00	41,740.00	4,176,153.50
Abra	481,807.40	3,125,714.15	5,000.00	41,740.00	3,654,261.55
Bangued		808,997.33	3,000.00	-1,7-0.00	808,997.33
Bucay	_	7,600.00	_	16,920.00	24,520.00
Danglas	128,777.60	20,880.00	_	70,320.00	149,657.60
Dolores	211,067.80	93,000.00	5,000.00	24,820.00	333,887.80
La Paz	211,007.00	50,000.00	3,000.00	24,020.00	50,000.00
Lacub	4,791.60	50,000.00			4,791.60
Lagangilang	137,170.40	16,406.82	-	-	153,577.22
Lagargilarig	137,170.40	768,240.00	-	-	768,240.00
Sallapadan	-	1,201,000.00	-	-	1,201,000.00
San Juan	-	34,440.00	-		34,440.00
San Quintin	-	550.00	-	-	550.00
	-	17,500.00	-		17,500.00
Tineg Tubo	-	,	-	-	107,100.00
	204 054 70	107,100.00	-	-	•
Apayao (Payag)	281,954.70	70,046.00	-	-	352,000.70
Calanasan (Bayag)	20,582.25	66,300.00	-	-	86,882.25
Conner	8,453.30	- 000.00	-		8,453.30
Flora	792.85	990.00	-	-	1,782.85
Luna	40.040.00	2,756.00	-	-	2,756.00
Pudtol	42,813.90	-	-	-	42,813.90
Santa Marcela	209,312.40	40.005.00	-	-	209,312.40
Benguet	-	12,025.00	-	-	12,025.00
Itogon	-	9,575.00	-	-	9,575.00
Kapangan	-	2,450.00	-	-	2,450.00
Baguio City	7,900.00	98,500.00	-	-	106,400.00
Ifugao	3,852.05	10,000.00	-	-	13,852.05
Kiangan	3,852.05	10,000.00	-	-	13,852.05
Mountain Province	27,578.20	10,036.00	-	-	37,614.20
Bontoc	-	8,256.00	-	-	8,256.00
Besao	14,200.00	-	-	-	14,200.00
Tadian	13,378.20	1,780.00	-	-	15,158.20

Note: The reflected DSWD assistance covers the cost of food and non-food items (FNIs) and financial assistance provided to the affected families / persons.

Source: DSWD FOs







Annex I. Photo Documentation

04 OCT 2024 President Ferdinand R. Marcos Jr., along with DSWD Secretary Rex Gatchalian and Undersecretary Diana Rose S. Cajipe facilitates the distribution of food and non-food items (FNIs), and provides financial assistance to families and persons affected by Super Typhoon "Julian" in Batanes.



04 OCT 2024 President Ferdinand Marcos Jr., and DSWD Secretary Rex Gatchalian demonstrates how the water filtration kit works in producing potable water during their visit in Basco, Batanes.











The Disaster Response Operations Management, Information and Communication (DROMIC) Division of DSWD-DRMB is closely coordinating with DSWD FOs for significant disaster response updates and assistance provided.

Prepared by:

Released by:

JANILYN D. PATALAN EZEQUIEL S. MACALANDA MARIE JOYCE G. RAFANAN